Last Chance Grade Permanent Restoration Project

Alternatives Analysis Report

Submittal SUB#031 November 2021



EA# 01-0F280 Project EFIS# 0115000099 Del Norte County, U.S. 101, PM 12.0/15.5





Table of Contents

1	Introduction	1
2	Project Purpose and Need	1
3	Project Stakeholders and Working Group Workshops	3
4	Alternatives Development and Evaluation (2015 – 2019)	3
5	Alternatives Considered During Screening Process (2020 – 2021)	6
6	Alternatives Screening Process	8
7	Results: Alternatives Carried Forward and Eliminated from Further Evaluation	14
8	Value Analysis 2021	16

TABLES

Table 1. Alternatives Considered during 2020/2021 Screening Process	7
Table 2. Performance Measures and Weighting Factors	11
Table 3. Alternatives Analysis Results Summary	12
Table 4. Alternatives Considered but Rejected from Further Study	.15

FIGURES

Figure 1. Project Location	2
Figure 2. Alternatives Evaluated During 2015-2019 Planning Efforts	4
Figure 3. Alternatives Considered During 2020/2021 Screening Process	7

ATTACHMENTS

Attachment A: Last Chance Grade 2020 Fact Sheet
Attachment B: Working Group Meeting Materials and Summaries
B1. Workshop 1 Series – December 2020
B2. Workshop 2 Series – March 2021
B3. Workshop 3 Combined Meeting – April 2021
Attachment C: Memorandum on Environmental Conditions – Constraints Map, including Sample GIS Map Analysis
Attachment D: Alternatives Analysis Results Worksheet – February 2021

1 Introduction

"Last Chance Grade", the section of United States Highway 101 (US 101) that extends from Wilson Creek to nine miles south of Crescent City in Del Norte County (post miles [PM] 12.0 to 15.5) (Figure 1), has been progressively sliding towards the Pacific Ocean since the roadway was first constructed. Due to the continual movement, ongoing construction and maintenance activities are necessary to keep the highway open to the traveling public. In order to find a long-term sustainable solution, the California Department of Transportation (Caltrans) has studied multiple alternative alignments and design options for the Last Chance Grade (LCG) Permanent Restoration Project.

The purpose of this report is to provide a summary of how the alternative alignments were developed, including screening, stakeholder outreach and participation, performance measure applications, analysis results, and the identification of the alternatives that will be carried forward for environmental review in the Draft Environmental Impact Report/Environmental Impact Statement (EIR/EIS) to be prepared in compliance with the California Environmental Quality Act (CEQA) and the National Environmental Policy Act (NEPA).

2 Project Purpose and Need

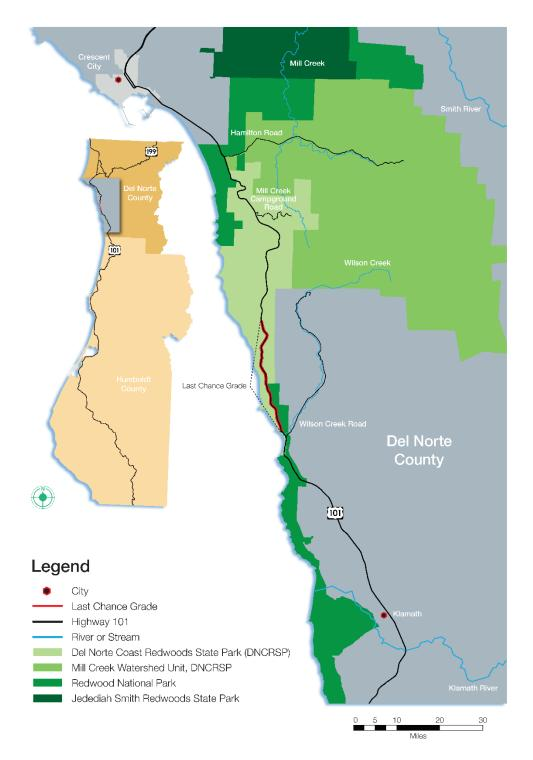
The purpose of the project is to develop a permanent solution to the instability and potential roadway failure at LCG. The project would consider alternatives that provide a more reliable connection and reduce maintenance costs while protecting the economy, natural resources, and cultural landscapes.

Landslides and road failures at LCG have been an ongoing problem for decades. A geologic study in 2000 conducted for Caltrans by the California Geological Survey mapped over 200 historical and active landslides (both deep-seated and shallow) within the corridor between Wilson Creek and Crescent City. Over the years, Caltrans has conducted a considerable number of construction projects and maintenance activities in the LCG area in order to keep the roadway open. Since 1981, landslide mitigation projects, including retaining walls, drainage improvements, and roadway repairs have cost over \$54 million (\$33 million Emergency Response Projects, \$21 million Non-Emergency Response Projects). A long-term sustainable solution at LCG is needed for many reasons, including the following:

- Economic ramifications of a long-term failure and closure;
- Risk of delay/detour to traveling public;
- Increasing maintenance and emergency project costs; and
- Increase in frequency and severity of large storm events caused by climate change.

Figure 1. Project Location

LOCATION MAP



3 Project Stakeholders and Working Group Workshops

Close coordination and collaboration with local, regional, and state partners is imperative for this project, as US 101 is a critical route, and there are various sensitive resources within the project area. This close coordination began in March 2014 when Caltrans established the LCG Partnership to create an active, working relationship with the agencies and groups that have management responsibilities for lands and resources that could be directly impacted by any realignment of the highway. In coordination with the LCG Partnership, four stakeholder Working Groups were created that include federal, state, and local governments, federally and non-federally recognized tribes, private sector industry groups, NGOs, and other concerned citizen groups. A list of participant organizations from each Working Group is provided in the LCG Fact Sheet (Attachment A).

- *Congressman Huffman's Stakeholder Working Group*: Representatives from local governments, Tribal groups, businesses, agencies, and environmental groups.
- *LCG Partners Working Group*: Stakeholders with land ownership and land management responsibilities.
- *Cultural Resources Working Group*: Stakeholders with responsibility for and expertise in cultural resource management and preservation.
- *Biological Resources Working Group*: Stakeholders with responsibilities for and expertise in natural resource management and permitting.

4 Alternatives Development and Evaluation (2015 – 2019)

Caltrans, in coordination with LCG Partnership stakeholders, completed preliminary engineering, economic, geotechnical, and environmental studies to identify potential long-term solutions for the project. The early planning and design efforts listed below¹ examined a broad range of design options and rejected options (Figure 2, Table 4) that would not meet the project purpose and need.

- 2015 Engineered Feasibility Study considered fourteen alternatives and rejected eight
- 2016 Project Study Report considered six alternatives
- 2018 Expert-based Risk Assessment added two alternatives
- 2018 Value Analysis Study Report rejected three alternatives
- 2019 Project Study Report Addendum added two alternatives

¹ The LCG project reports referenced herein are available on the LCG Project website's document library: <u>www.lastchancegrade.com</u>.

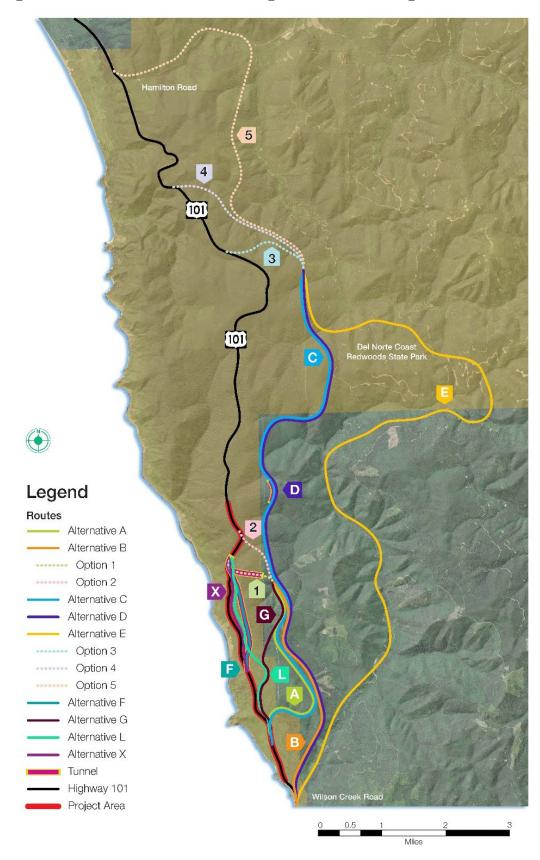


Figure 2. Alternatives Evaluated During 2015-2019 Planning Efforts

The 2015 Engineered Feasibility Study considered 14 alternatives to minimize or avoid the risk of roadway failure and reduce ongoing maintenance costs, while considering environmental and cultural factors. The study developed the alternatives using design criteria based on constructability, adherence to design standards, and impacts to the environment and sensitive resources. Based on the results of this study, eight alternatives were eliminated, and the remaining six recommended for further study:

2015 Engineered Feasibility Study				
Alternatives Considered	Recommended for Study			
A1: Rudisill Road to LCG Tunnel	A1: Rudisill Road to LCG Tunnel			
A2: Rudisill Road to Damnation Trailhead	A2: Rudisill Road to Damnation Trailhead			
B1: Wilson Creek Bridge to LCG Tunnel				
B2: Wilson Creek Bridge to Damnation Trailhead				
C3: Rudisill Road to South of Mill Creek Access	C3: Rudisill Road to South of Mill Creek Access			
C4: Rudisill Road to North of Mill Creek Access	C4: Rudisill Road to North of Mill Creek Access			
C5: Rudisill Road to Hamilton Road	C5: Rudisill Road to Hamilton Road			
D3: Wilson Creek Bridge to South of Mill Creek Access				
D4: Wilson Creek Bridge to North of Mill Creek Access				
D5: Wilson Creek Bridge to Hamilton Road				
E3: Wilson Creek Road to South of Mill Creek Access				
E4: Wilson Creek Road to North of Mill Creek Access				
E5: Wilson Creek Road to Hamilton Road				
F: Tunnel Bypass	F: Tunnel Bypass			

The 2016 Project Study Report (PSR) performed a more detailed analysis and refinement of the six alternatives recommended by the Engineered Feasibility Study.

In 2018, the Geotechnical Expert-based Risk Assessment estimated the risks of the alignments with respect to cost, mobility, and closure for up to a 50-year project life. The analysis included two additional alternatives: Alternative X, an alignment approximately along the existing highway to determine whether a lower cost alternative with less right of way needs may be feasible, and Alternative L as a possible improvement to Alternative X from a geotechnical perspective.

2018 Geotechnical Expert-based Risk Assessment				
Alternatives Considered	Recommended for Study			
A1: Rudisill Road to LCG Tunnel	A1: Rudisill Road to LCG Tunnel			
A2: Rudisill Road to Damnation Trailhead	A2: Rudisill Road to Damnation Trailhead			
C3: Rudisill Road to South of Mill Creek Access	C3: Rudisill Road to South of Mill Creek Access			
C4: Rudisill Road to North of Mill Creek Access	C4: Rudisill Road to North of Mill Creek Access			
C5: Rudisill Road to Hamilton Road	C5: Rudisill Road to Hamilton Road			
F: Tunnel Bypass	F: Tunnel Bypass			
	L: Upslope Realignment from Rudisill Road to South of			
	Damnation Trailhead			
	X: End-to-End Re-engineering On Alignment			

The 2018 Value Analysis Study analyzed the eight alternatives from the 2015 Engineered Feasibility Study and 2018 Expert-based Risk Assessment and provided possible cost,

schedule, and/or performance improvement recommendations. The 2018 Value Analysis Study recommended removing three alternatives (C3, C4, and C5) from further consideration due to environmental effects.

2018 Value Analysis Study				
Alternatives Considered	Recommended for Study			
A1: Rudisill Road to LCG Tunnel	A1: Rudisill Road to LCG Tunnel			
A2: Rudisill Road to Damnation Trailhead	A2: Rudisill Road to Damnation Trailhead			
C3: Rudisill Road to South of Mill Creek Access				
C4: Rudisill Road to North of Mill Creek Access				
C5: Rudisill Road to Hamilton Road				
F: Tunnel Bypass	F: Tunnel Bypass			
L: Upslope Realignment from Rudisill Road to South of	L: Upslope Realignment from Rudisill Road to South of			
Damnation Trailhead	Damnation Trailhead			
X: End-to-End Re-engineering On Alignment	X: End-to-End Re-engineering On Alignment			

In 2019, Caltrans issued an addendum to the 2016 PSR to describe the changes to the project's scope, alignments, and design concepts. In the addendum, two new eastern alignment alternatives were added to reduce the longer, "S-curve" portions of the A alignments.

2019 PSR Addendum			
Alternatives Considered	Recommended for Study		
A1: Rudisill Road to LCG Tunnel	A1: Rudisill Road to LCG Tunnel		
A2: Rudisill Road to Damnation Trailhead	A2: Rudisill Road to Damnation Trailhead		
F: Tunnel Bypass	F: Tunnel Bypass		
	G1: Retreat from Rudisill Road to LCG Tunnel		
	G2: Retreat from Rudisill Road to Damnation Trailhead		
L: Upslope Realignment from Rudisill Road to South of	L: Upslope Realignment from Rudisill Road to South of		
Damnation Trailhead	Damnation Trailhead		
X: End-to-End Re-engineering On Alignment	X: End-to-End Re-engineering On Alignment		

5 Alternatives Considered During Screening Process (2020 – 2021)

Based on the results of the alternatives development and evaluation process described above, the seven Build Alternatives from the 2019 PSR Addendum were identified for further analysis and refinement. Figure 3 shows the location of the alternatives, and Table 1 contains a summary of each alternative. Additional information is provided in the January 2020 LCG Fact Sheet (Attachment A).





Alternative	Description	Construction Length (miles)	Estimated Footprint Size (acres)	Estimated Capital Cost (\$ Millions) ^a
A1	Departs US 101 at PM 13.47, heading inland, and reconnects with US 101 at PM 15.56. A1 includes a 2,425-foot-long tunnel that begins inland and ends near PM 15.56.	3.4 miles	359.9 acres	\$1,078M
A2	Follows Alternative A1 for the initial 2.3 miles where it then continues northward, reconnecting to US 101 at PM 15.92. A2 does not include a tunnel.	3.5 miles	371.6 acres	\$690M
F	Constructs a 5,600-foot-long tunnel. Departs US 101 at PM 14.06 and reconnects with US 101 at PM 15.56.	1.5 miles	15.4 acres	\$930M
G1	Departs US 101 at PM 13.47, and reconnects with US 101 at PM 15.56. Shares the same southern alignment as Alternative L (below) and the same northern alignment as Alternative A1. Includes the same 2,425-foot-long tunnel alignment as A1.	3.0 miles	348.7 acres	\$880M
G2	Follows Alternative G1 for the initial 2.4 miles and reconnects to US 101 at PM 15.92. Shares the same northern alignment as Alternative A2. Alternative G2 does not include a tunnel.	3.1 miles	359.5 acres	\$520M
L	Departs the existing alignment at PM 13.47, remains upslope of the existing alignment, and reconnects to US 101 at PM 15.56.		167.5 acres	\$360M
Х	Maintains the existing US 101 alignment with segments of realignment and a dewatering component to improve the stability of the slide.	1.1 miles	35.7 acres	\$220M

^a These estimated capital costs are taken from the Alternatives Analysis process in February 2021.

6 Alternatives Screening Process

Caltrans held workshops with the Working Groups in December 2020, March 2021, and April 2021 to present the alternatives screening methodology, receive input on the process used to assess the alternatives, and provide a transparent and defensible process for eliminating alternatives. Working Group members provided constructive input on the alternatives, evaluation methodologies, and performance measures.

Working Group meeting presentations and summaries are provided in Attachment B. The Alternative Screening Process and summary of the results are described below.

Screening alternatives is a process of comparing and evaluating alternatives to determine which options are technically feasible, responsive to the region's unique geotechnical conditions, and cost-effective, while respecting important natural and cultural resources. Screening adds value to the preliminary engineering and environmental phase because it:

- Assesses the range of possible alternatives,
- Identifies the technically and economically feasible alternatives for further detailed study in the environmental document,
- Saves time and resources by narrowing the footprint area for detailed studies,
- Reduces the area and extent of ground-disturbing studies for selection of the final alternative, and
- Provides higher level of certainty and a lowered risk of schedule delay in the environmental phase.

Step 1. Identify Performance Measures and Screening Methodology

The first step in the screening process was to identify performance measures to use to evaluate alternatives. These measures were developed based on the project purpose and the consensus-based list of values and benefits contained in the December 2015 *Huffman Stakeholder Group Consensus White Paper*¹. The performance measures focus on measurable criteria, such as probability of long-term closure, using available data. The initial sixteen performance measures are listed in the Workshop #1 presentation materials (Attachment B1).

During Workshop #1 in December 2020, the identified performance measures were presented to each Working Group; group members then suggested additions and refinements. For example, the Biological Resources Working Group encouraged the use of tree counts over reporting acreage by forest/habitat type alone. The Working Groups also considered how to weight the performance measures, identified risks to project success, and discussed the relative importance of performance measures. See the Workshop #1 summary in Attachment B1 for more information.

After Workshop #1, Caltrans revised the list of performance measures and their measurable criteria, established a weighting method for the performance measures, and recognized "core factors" — performance measures that were consistently acknowledged as most important by all Working Groups. Core factors include cost to build, cost to mitigate, and tree impacts.

Step 2. Apply Weighted Performance Measures to Alternatives

During the next step in the screening process, Caltrans collected and analyzed data and applied the weighted performance measures to each Build Alternative. Preliminary results of the alternatives analysis were presented to the Working Groups in March 2021, at Workshop #2 (Attachment B2).

Data Sources - Sources of information used to evaluate the alternatives included qualitative assessments, engineering assessments, geographic information system (GIS) analyses, and field inspections of the potential project locations.

Qualitative Assessment - Qualitative performance measures were developed to describe the alternative alignments, including constructability, traffic mobility, geotechnical risks, cost to maintain, and cost to mitigate for environmental effects. Metrics for qualitative assessments included general scales (e.g., high, medium, low) and percentages/probabilities.

Engineering Assessment - Engineering assessments were provided for a number of measures that could be readily quantified at this stage of project development, such as project length, travel time, construction duration, capital costs, cut/fill material balance, and key features of the alignment.

GIS Analysis - The bulk of the analysis was performed using GIS data to assess impacts to sensitive habitats, aquatic resources (i.e., streams), wildlife connectivity, edge effects, and recreational facilities (e.g., trails and campgrounds). A memo describing the environmental constraints mapping and associated data sources is provided in Attachment C. Attachment C also displays sample maps used in the analysis.

Field Inspections - Experienced engineers, biologists, and environmental analysts conducted field reviews of the potential alternatives to identify conditions not visible in aerial photos or on maps. Most notably, sample plots within mapped vegetation communities in the project area were used to identify tree sizes and densities. These plots were extrapolated using aerial photo interpretation to estimate the number and size of trees to be potentially affected by each alternative. Refer to Workshop #2 presentation materials in Attachment B2 for estimated tree removal results.

Core Factors and Performance Measure Weighting - To normalize the metrics across performance measures, Caltrans applied a normalizing scale, which allowed for the comparison of data with different units. In other words, performance measures ranked high, medium, and low could be compared to measures reported in acres. The measures were normalized to a scale of 1 to 5, with 1 representing the lowest level of impact, least amount of time, lowest cost, etc., and 5 representing the highest level of impact, most amount of time, highest cost.

Weighting of core factors was developed based on input from the Working Groups and the Caltrans team. A weighting factor of 1 to 5 was applied to each performance measure, with 5 being given to the measures deemed most important. The performance measures and their associated weight are shown in Table 2.

To determine the effects of weighting on the ranking of alternatives, a sensitivity analysis was conducted to compare various scenarios of normalizing and weighting performance measures. For example, the weight of core factors was doubled or tripled, weighting was eliminated, weighting was adjusted for operational factors, or just the natural or core factors were used. The analysis concluded that the weighting did not produce substantially different results in alternative ranking.

Once the performance measures were normalized and weighted, the numbers were multiplied to receive a final score, and determine the ranking of alternatives. For example, the normalized score for trees for each alternative was multiplied by the factor weight of 5 for a final score for each alternative. Normalized scores, weighted scores, and results are displayed in Attachment D.

	enormance n	leas	
Performance Measure	Factor Weight		
CORE FACTORS			
Trees	5		Re
Cost to construct	5		Co
Cost of mitigation	5		Ν
			St
	•		N
OPERATIONAL FACTO	RS		Di
Road closure potential	4		Lo
			С
Cost to maintain (relative to	1		
existing)			
Traffic mobility	3		Μ
			ha
			Μ
CONSTRUCTION FACTO	ORS		de
Footprint size	4		Μ
Time to construct	3		Ν
			su
Cut/fill deposited within project	4		Po
area			С
Cut/fill to be deposited offsite	4		
Trail relocation potential	2		Ν
	•	•	١M

Table 2. Performance Measures and Weighting Factors

Performance Measure	Factor Weight			
NATURAL FACTORS - VEGETATION				
Red Alder	3			
Coastal Scrub/Grassland	3			
New edges in National and State Parks	3			
New edges in Green Diamond land	1			
Logged and other young conifer/redwood lands	2			
NATURAL FACTORS - WILDLIFE				
Marbled murrelet occupied habitat	4			
Marbled murrelet designated critical habitat	2			
Marten core habitat	3			
Northern spotted owl suitable habitat	4			
Potential to disrupt wildlife connectivity	3			
NATURAL FACTORS – AQUATIC				
New tributary crossings	3			
Wilson Creek watershed disturbance	1			

Preliminary Analysis Results

The preliminary results of the alternatives analysis were presented at Workshop #2 (Attachment B2 and Table 3): alternatives F (Tunnel Bypass) and X (Re-Engineered Existing Alignment) scored and ranked best overall.

- Alternative F consistently scored in the top two for all categories of performance measures (i.e., core factors, operational factors, construction factors, and natural factors).
- Alternative X scored in the top two for all categories except in operational factors, where it ranked in the bottom two.
- Alternative G1 and G2 consistently scored worse than the other alternatives except in operational factors, where the G alternatives outperformed Alternatives X and L.
- Alternative A1 and A2 ranked fourth and third overall; the A alternatives performed well in operational factors.
- Alternative L ranked fifth overall, performing worst in operational factors.

The sensitivity analysis showed that rankings remained essentially stable until/unless weightings were significantly increased beyond the 1 to 5 scale.

				hted Scores by Alternative			Possible Score	
Performance Measure Category	x	L	F	A1	A2	G1	G2	Range (Lowest = Best)
Core Factors (Trees, Construction and Mitigation Costs)	35	55	45	55	55	65	55	15 - 75
Operational Factors	40	40	8	8	8	24	24	8 - 40
Construction Factors (Time to Construct, Cut/Fill Volumes, etc.)	35	55	31	59	55	59	59	17 - 85
Natural Resource Factors (Animals, Vegetation, Aquatic)	42	86	38	94	94	110	110	32 - 160
All Factors	152	236	122	216	212	258	248	72 - 360
Alternatives Ranking (1-7) for All Factors	2	5	1	4	3	7	6	n/a

Table 3. Alternatives Analysis Results Summary

Step 3. Request Stakeholder Concurrence of Alternatives Ranking

In April 2021, all Working Groups met in one session for Workshop #3. Results of the analyses recommended eliminating Alternatives A1, A2, G1, G2, and L from further study and carrying forward Alternatives X and F for further refinement.

- Alternatives F and X performed best during the alternatives analysis. By moving forward with these alternatives, there would be fewer environmental impacts (including less tree removal), study cost would be reduced, and the area required for assessment would be reduced, shortening the project schedule by one year.
- Alternatives G1 and G2 ranked worst overall and were eliminated because they have a longer construction duration and larger project footprint, resulting in substantially higher environmental impacts than Alternatives X or F.
- Alternatives A1 and A2 ranked fourth and third overall, but were also eliminated for their substantially higher environmental impacts than Alternatives X or F.
- Alternative L, ranked fifth overall, was also eliminated based on core and natural resource factors, combined with geotechnical risks.

Workshop #3 gave stakeholders an opportunity to provide feedback on the process and on the final determination on what alternatives to move forward into the draft environmental document. Polling results from the meeting (Attachment B3) indicated there was general support for the

recommendation to proceed with further study of Alternatives F and X, and to remove Alternatives L, A1, A2, G1 and G2 from further study at this time. There was concern voiced related to narrowing the field to only two build alternatives, based on perceptions that Alternatives F and X are not feasible, are too expensive, and/or lack popular support. However, the majority of stakeholders expressed trust in the process and satisfaction with progress made.

7 Results: Alternatives Carried Forward and Eliminated from Further Evaluation

Alternatives F (Tunnel Bypass) and X (Re-Engineered Existing Alignment) will be carried forward as the Build Alternatives for further study in the draft environmental document.

2021 Alterna	tives Analysis
Alternatives Considered	Recommended for Study
A1: Rudisill Road to LCG Tunnel	
A2: Rudisill Road to Damnation Trailhead	
F: Tunnel Bypass	F: Tunnel Bypass
G1: Retreat from Rudisill Road to LCG Tunnel	
G2: Retreat from Rudisill Road to Damnation Trailhead	
L: Upslope Realignment from Rudisill Road to South of	
Damnation Trailhead	
X: End-to-End Re-engineering On Alignment	X: End-to-End Re-engineering On Alignment

Other alternatives considered during the project development and alternatives screening process have been eliminated. See Table 4 for a summary of the alternatives eliminated from further analysis, including the rationale for elimination, and refer to Attachment D for detailed results of the Alternative Analysis performance measure analysis.

Alternative	Description	Justification for Eliminating this Alternative	Source Document
A1 A2	Rudisill Road to LCG Tunnel Rudisill Road to Damnation Trailhead	Alternatives A1 and A2 had a longer construction duration and larger project footprint than Alternatives X or F, resulting in substantially higher environmental impacts. For these reasons, these alternatives were rejected.	Alternatives Analysis 2021
B1	Wilson Creek Bridge to LCG Tunnel	Alternatives B1 and B2 had greater habitat and cultural landscape impacts, larger	Engineered
B2	Wilson Creek Bridge to Damnation Trailhead	construction footprint, and more earthmoving than Alternatives A1 and A2, without added value. For these reasons, these alternatives were rejected.	Feasibility Study 2015
C3	Rudisill Road to South of Mill Creek Access	Alternatives C3, C4, and C5 had the greatest project footprints and substantial	Value Analysis
C4	Rudisill Road to North of Mill Creek Access	old growth redwood and wildlife impacts. For these reasons, these alternatives were rejected.	Study 2018
C5	Rudisill Road to Hamilton Road		
D3	Wilson Creek Bridge to South of Mill Creek Access		Fusie stand
D4	Wilson Creek Bridge to North of Mill Creek Access	Alternatives D3, D4, and D5 had greater potential impacts on habitat and cultural landscapes than the C alternatives, without added value. For these reasons,	Engineered Feasibility Study 2015
D5	Wilson Creek Bridge to Hamilton Road	these alternatives were rejected.	
E3	Wilson Creek Road to South of Mill Creek Access	The E alternatives had larger habitat impacts than the C and D alternatives, with	Engineered
E4	Wilson Creek Road to North of Mill Creek Access	no advantage over those other alternatives. The E alternatives also added additional travel time and had greatest potential barrier to wildlife connectivity	Feasibility Study 2015
E5	Wilson Creek Road to Hamilton Road	and watershed integrity. For these reasons, these alternatives were rejected.	
G1	Retreat from Rudisill Road to LCG Tunnel	Alternatives G1 and G2 had a longer construction duration and larger project footprint than Alternatives X or F, resulting in substantially higher environmental	Alternatives
G2	Retreat from Rudisill Road to Damnation Trailhead	impacts. Alternatives G1 and G2 also had a "medium" geotechnical risk. For these reasons, these alternatives were rejected.	Analysis 2021
L	Upslope Realignment from Rudisill Road to South of Damnation Trailhead	Alternative L had a "medium" geotechnical risk and a larger project footprint than Alternatives F or X, resulting in higher environmental impacts and impacts to parklands. For these reasons, this alternative was rejected.	Alternatives Analysis 2021

 Table 4. Alternatives Considered but Rejected from Further Study

¹ The LCG project reports referenced are available for review on the LCG Project website's document library: <u>www.lastchancegrade.com</u>.

8 Value Analysis 2021

Based on the results of the 2020-2021 screening process, Caltrans conducted a Value Analysis (VA) that focused on evaluating improvements to Alternatives F and X for potential further refinement. The VA was conducted on July 7-9 and July 13-15, 2021, and included design, tunnel, and dewatering experts, as well as representatives from State Parks and the National Park Service. The VA developed five (5) recommendations for Alternative X, three (3) recommendations for Alternative F, and one (1) recommendation that would merge Alternatives X and F (Table 5). These recommendations included concepts for dewatering the landslides, scheduled daily road closures during construction, construction phase procurement strategies, and providing for an on-site construction staging area to facilitate construction of the north portal, in addition to other recommendations. Review and consideration of the VA alternatives by Caltrans Executive staff resulted in the decision to carry forward some of these refined design options. Table 5 summarizes these refined alternatives and rationale for rejecting or carrying them forward.

VA Alternative	Description	Determination
X-1: Construct a	Construct several horizontal drain collection	Retained for Further Study. The
drainage gallery in	tunnels about 9 feet in diameter. This alternative	drainage gallery alternative will be
stable ground below	also includes drainage wells that radially fan	developed as part of the process
the slip surfaces	upward and convey water from the slope. It	of refining Alternative X.
	eliminates the tributary tunnels and vertical	
	drainage wells in the baseline design.	
X-2: Implement one	This VA alternative proposes to implement two	Rejected. Although the temporary
4-hour and one 2-	full closures daily (one 4-hour and one 2-hour	closures could reduce the
hour full closure	closure) to reduce the project construction	construction schedule by
daily	duration by approximately three months. The	approximately 3 months, the
	main benefit of this VA alternative would be to	temporary impacts to local
	provide unobstructed use of the project site.	economy and quality of life
		override schedule benefits.
X-3: Use separate	Two separate contractors would be used: one for	Retained for Further Study. The
contract for	the retaining wall work and a second for	concept of separate contracts
retaining wall	subsurface drainage work. This alternative results	should be considered as this
construction and for	in a reduction in contractor overhead, which is	approach could result in cost
global dewatering	estimated at 1% of the total project cost.	savings. This option should be
		studied in refining both Alternative
		X and Alternative F.
X-4: Construct	This idea would supplement the construction of	Retained for Further Study. The
subdrains with	subdrains with multiple connecting lines in the	subdrain features are expected to
multiple lines above	slopes above the retaining walls. These lines	reduce geotechnical risk.
proposed retaining	would intercept water before it can cause	
walls	localized slides and/or recharge of the	
	groundwater. The main benefit of this VA	
	alternative is to reduce the water pressure on the	
	retaining walls in order to improve slope stability.	
X-5: Narrow the	This idea suggests reducing the terrace width to	Retained for Further Study. This
retaining wall	20 feet in order to keep a stable slope. This will	option could narrow the project's
terrace width from	narrow the project's footprint. The 60-foot width	footprint, reducing environmental
60feet to 20 feet	proposed in the original project plans may be too	impacts, saving costs, and
	wide. This idea requires geotechnical analysis.	shortening construction duration.

Table 5. Summary of Value Analysis Results

F-1: Construct a	This VA alternative proposes to construct a	Retained for Further Study. The
smaller single-bore	smaller single-bore tunnel and include one egress	single-bore option would be
tunnel with one	corridor in lieu of two egress corridors. It would	studied as a cost-saving tunnel
egress corridor	reduce the external diameter to 60 feet and the	design. However, the twin-bore
	crown to 32 feet above the roadway. The main	tunnel would remain the default
	benefit of this VA alternative is to save excavation	option for Alternative F.
	costs, as it would eliminate one egress tunnel and	
	its related costs.	
F-2: Extend and	Realign the south portal tunnels further east by	Retained for Further Study. This
realign south portal	approximately 75 feet and extend their length by	optional tunnel design will be
tunnels to span poor	500 feet to avoid unstable geologic conditions	developed within the current
geological soil	that the baseline design involves.	footprint of environmental studies
conditions		as part of the process of refining
		Alternative F.
F-3: Provide an	The baseline design does not show the details of	Rejected. The staging area would
additional one-acre	the north portal staging area. This VA alternative	create excessive impacts to State
staging area by the	proposes to reconfigure the north portal area to	Parks so was rejected; however,
north portal	provide an additional construction staging area,	the team would investigate using
	which would help facilitate construction and	the existing passing lane north of
	provide significant time savings. At the time of the	the portal location as an additional
	VA study there were too many unknowns to	staging area.
	accurately quantify cost impacts for this idea.	
C-1: Construct	This VA alternative proposes to combine elements	Rejected. Although this approach
9,800-foot single-	of Alt. X and Alt. F to construct a single-bore	would meet the purpose and need,
bore tunnel for NB	tunnel for NB US-101 traffic and rehabilitate the	it would result in environmental
traffic and	existing US-101 alignment for SB traffic. This	impacts from both Alternative X
rehabilitate existing	rehabilitation of US-101 would also include	and F. The environmental impacts
US-101 for SB traffic	accommodations for cyclists and pedestrians.	outweigh the cost and schedule
		benefits of this hybrid alternative.
		beneficitio of this hybrid alternative.

ATTACHMENT A

LAST CHANCE GRADE 2020 FACT SHEET



The Last Chance Grade (LCG) Project is a collaborative effort to find a permanent solution to instability and roadway failure on a 3-mile segment of US Highway 101 in Del Norte County, extending from Wilson Creek to 9 miles south of Crescent City.

To be successful, the LCG project requires close coordination and collaboration among local, regional, and state partners. We have assembled a diverse group of stakeholders to analyze potential alternatives for the highway. Because the project area is located within a UNESCO World Heritage site, contains old-growth redwoods, and protected animal and plant species, we must be diligent in our approach to each alternative. A complete, thorough, and inclusive process now can help ensure the efficient implementation of the chosen alternative in the future.

CURRENT FUNDING

\$50M

is funded to complete the Project Approval and Environmental Document (PA&ED) phase.

\$4.5M

has been spent on the environmental and Geotech studies.

SCHEDULE

• 2018–2026

Environmental Document process initiated (8 years)

- Ground surveys
- Botanical studies (2 years)
- Geotechnical studies
- Wetland delineations
- US Fish and Wildlife Service Biological Assessment and Biological Opinion
- National Marine Fisheries Service (NMFS) Biological Assessment and Biological Opinion
- Traffic studies
- Other studies and analysis
- CEQA/NEPA Public Workshops and Comment period
- 2026-2031

Design and Permitting Phase

2031–2039
 Construction Phase



QUICK FACTS

A 2018 regional economic study estimated that a full one-year closure of Last Chance Grade would cost the region hundreds of millions of dollars, including:





PROJECT ALTERNATIVES

The Last Chance Grade project is developing seven build alternatives that are described below. Here are a few key points about the alternatives:

- Construction capital costs range from roughly \$295M to \$1.1B.
- Each alignment has at least some impacts to old growth redwood trees, cultural resources and/or protected species.
- All build alternatives are located within a UNESCO World Heritage Site.

1 ALTERNATIVE A1 Departs from US 101 at PM 13.47, heading inland, and reconnects with 101 at PM 15.56. A1 includes a 2.425 ft. tunnel near PM 15.56.

ESTIMATED CAPITAL COST: \$672M

2 ALTERNATIVE A2 Follows Alternative A1 for the initial 2.3 miles and reconnects to existing US 101 at PM 15.92. A2 does not include a tunnel, but it passes through a section of old growth forest.

ESTIMATED CAPITAL COST: \$300M

G 1 ALTERNATIVE G1 Shares the same northern alignment as Alternative A1 (including the tunnel) and the same southern alignment as Alternative L below.

ESTIMATED CAPITAL COST: \$672M

G 2 ALTERNATIVE G2 Shares the same northern

alignment as Alternative A2 and the same southern alignment as Alternative L below. It also passes through a section of old growth forest.

ESTIMATED CAPITAL COST: \$295M

ALTERNATIVE F E Includes construction of a 5,600 ft. tunnel, departing US 101 at PM 14.24 and reconnecting at PM 15.56.

ESTIMATED CAPITAL COST: \$1.1B



ALTERNATIVE L

Retreats up to 650 feet inland from the current alignment. The alignment includes cuts, structures, surface and subsurface drainage, and a resilient roadway prism.

ESTIMATED CAPITAL COST: \$300M



X ALTERNATIVE X

Retains the existing alignment, with two areas that straighten curves and one that retreats approximately 130 feet inland for geotechnical stability and longevity.

ESTIMATED CAPITAL COST: \$300M

PROJECT IN	FORMATION
EA	01-0F280
EFIS	0115000099
Location	DN 101 PM 12.0/15.5
Project Description	Del Norte County from Wilson Creek Bridge to 3.8 miles north of Wilson Creek Bridge

PROJECT PARTNERS

The Last Chance Grade Project is a collaborative effort between Caltrans and its many partners. Together, we are working to find the most viable and least impactful alternative. A list of current Last Chance Grade project partners is provided below.

COLLABORATIVE GROUPS

Congressman Huffman's Stakeholder Group

Along with Caltrans, the group includes representatives from local government, tribal groups, businesses, agencies, and environmental groups who provide feedback to all the partners involved.

Last Chance Grade Partners

The members of this group all have land ownership and land management responsibilities.

Biological Resources Working Group These members have responsibilities for natural resource

management and permitting.

• Cultural Resources Sub-Working Group These members have responsibilities for cultural resources management and permitting.

CITIZEN GROUPS	LAND MANAGERS	Permits Provided to the Project
Crescent City-Del Norte Chamber of Commerce	California Department of Parks and Recreation	ROE, Scientific Investigation Permit, 4f
Environmental Protection Information Center (EPIC)	Green Diamond Resource	Permit to Enter (PTE)
Friends of Del Norte		ARPA Permit, 4f, ROE,
Last Chance Grade Advisory Committee	National Park Service	Scientific Collection
Save the Redwoods League	LOCAL BUSINESSES	1 on me
ELECTED OFFICIALS	C. Renner Petroleum	
Assembly Member Jim Wood, 2nd District	Rumiano Cheese	
Congressman Jared Huffman	RESOURCE & PERMITTING AGENCIES	Permits Provided to the Project
Congressman Peter DeFazio, 4th District Oregon	Army Corps of Engineers	404 Permit
State Senator Mike McGuire, 2nd District	California Coastal Commission	Coastal Development Permit
GOVERNMENT AGENCIES	California Department of Fish and Wildlife	1600 Permit, CESA Consultation
California Highway Patrol	NOAA Fisheries (NMFS)	ESA Consultation
Caltrans • • • •	North Coast Regional	
City of Crescent City	Water Quality Control	401 Permit, NEPA
Crescent City Harbor Commission	United States	
Curry County (OR)	Environmental Protection	401 Permit, NEPA
Del Norte County	Agency (EPA)	ESA Consultation
Del Norte Local Transportation Commission (DNLTC)	TRIBES	ESA Consultation
Federal Highway Administration (FHWA) Sacramento	Elk Valley Rancheria	
FHWA Geotech, Colorado	Resighini Rancheria	•
Humboldt County	Tolowa Dee-ni' Nation	
Humboldt County Association of	Tolowa Nation	•
Governments	Yurok Tribe	

For more information, visit LastChanceGrade.com or contact: Jaime Matteoli, Last Chance Grade Project Manager, lastchancegrade@dot.ca.gov, (707) 441-2097, TTY 711



ATTACHMENT B

WORKING GROUP MEETING MATERIALS AND SUMMARIES

- B1. Workshop 1 Series December 2020
- B2. Workshop 2 Series March 2021
- **B3. Workshop 3 Combined Meeting April 2021**

B1. Workshop 1



Last Chance Grade Alternatives Assessment Workshop #1 December 2020 Summary of Results

Prepared by:



Moore Iacofano Goltsman, Inc. 800 Hearst Avenue Berkeley, CA 94710

December 2020

I. Introduction

Workshop Purpose and Format

As part of the ongoing process to select a safe, reliable long-term alternative at Last Chance Grade in on U.S. Highway 101 in Del Norte County, California, Caltrans is currently considering whether any of the seven remaining build alternatives can be eliminated from further study and which will be moved forward into the EIR/EIS process. To that end, they are developing an alternatives analysis tool based upon criteria and related performance measures for each of the project's major objectives. Caltrans hosted the first in a series of three workshops designed to solicit and refine Last Chance Grade stakeholder input on the methodology and criteria. The full process will be as follows:

- Workshop 1: Purpose—get stakeholder input on the initial proposed methodology and criteria used to select the alternatives. The Workshop 1 series was completed December 14-17, 2020.
- Workshop 2:
 - Prior to Workshop 2, the project team will refine the methodology, considering all criteria and measurements suggested by the stakeholders during Workshop 1. They will take into account the data needed to achieve a metric, whether another metric could serve as a proxy, and if the criteria or metric is of significance to differentiate one alternative from another. They will then apply it to the remaining alternatives.
 - Workshop 2 Purpose—discuss results of initial application of methodology; discuss potential further refinements to methodology and criteria. The Workshop 2 series will be scheduled for the week of March 15, 2021.
- Workshop 3:
 - Prior to Workshop 3, the project team will complete the alternatives analysis using the refined criteria and methodology.
 - Workshop 3 Purpose—share results of final alternatives analysis as completed using refined criteria and methodology. The Workshop 3 series will be scheduled in late April 2021.

The same workshop was held four times for the benefit of each of the four Last Chance Grade working groups. These include:

- Cultural Resources Working Group: Members have responsibilities for cultural resources management and permitting.
- Biological Resources Working Group: Members have responsibilities for natural resource management and permitting.
- Last Chance Grade Partners: Members have land ownership and land management responsibilities.
- Congressman Huffman's Stakeholder Group: Along with Caltrans, the group includes representatives from local government, tribal groups, businesses, agencies, and environmental groups who provide feedback to all the partners involved.

Some organizations are members of more than one working group. Participants belonging to multiple groups were welcomed to participate in multiple meetings if their schedule permitted. However, if they preferred to limit their attendance, they were encouraged to choose the group or groups wherein they'd most like to share their viewpoints.

The workshops, held via Zoom, were designed to be interactive. Participants viewed a presentation reviewing the alternatives analysis process, timeline, project need and purpose, history of alternative selection, and proposed criteria and performance measures for five major objectives of the alternatives analysis process. The presentation is attached as Appendix A, "Workshop Materials."

The presentation provided context for how criteria will be used to evaluate alternatives both in the current and future stages of the project. Caltrans is hoping to identify criteria that can be measured, for which there is adequate data, and that represent comprehensive objectives. Not all criteria may be used for evaluating which alternatives move forward in the EIR/EIS. Some might be used in future steps of the alternatives analysis. It was also noted that weighting the different criteria is not crucial at this point since the preferred alternative is not being selected at this point; it is only necessary to determine which alternatives will be removed from consideration prior to the EIR/EIS process.

Following the presentation, they were asked to review and discuss the suggested criteria and metrics for each objective, considering the following:

- Do these criteria reflect what is valued?
- Are there any gaps or duplicates?
- Do the performance measures quantify what is important to assess this criteria?
- Should any of these be weighted much higher than others?

Participants used a combination of the Zoom Chat feature and spoken discussion to provide input. Their comments, along with information from the project team in response to their questions, were recorded on a digital whiteboard. The full digital whiteboards are reproduced in Appendix B, "Workshop Results."

Following the discussion, participants were asked to respond to a series of polling questions gauging their level of support. First, they were asked to identify their level of support for the overall alternatives analysis process as described during the workshop (highly supportive, somewhat supportive, neutral, somewhat unsupportive, or do not support). Then they were asked to identify to what degree they supported the revisions as discussed for each objective and associated criteria (highly supportive, somewhat supportive, neutral, somewhat unsupportive, or not support of the revisions do not address my concerns). It was emphasized that this was not intended to be a binding vote, but simply a way to get a sense of the general level of support for the revisions that were discussed. The polling results are also included in Appendix B.

Workshop Attendance

In addition to Caltrans District 1 and project team staff, the following organizations were represented at the four workshops:

Cultural Resources Working Group California State Parks National Park Service / Redwood National Park 	Partner Working Group • California State Parks • Elk Valley Rancheria • Green Diamond Resource Company • Redwood National Parks • Tolowa Dee-Ni' Nation • Yurok Tribe
 Biological Resources Working Group California Coastal Commission California Department of Fish and Wildlife California State Parks Elk Valley Rancheria National Oceanic and Atmospheric	 Huffman Stakeholder Group Crescent City-Del Norte Chamber of Commerce Del Norte County Board of Supervisors Del Norte Local Transportation Commission Environmental Protection Information Center
Administration National Park Services State Water Resources Control Board Tolowa Dee-Ni' Nation US Army Corps of Engineers US Environmental Protection Agency US Fish and Wildlife Service	(EPIC) Friends of Del Norte Green Diamond Resource Company Humboldt County Association of Governments Humboldt County Board of Supervisors Office of Representative Jared Huffman Redwood National Parks Resighini Rancheria Save the Redwoods League

II. Key Findings

A high-level summary of stakeholders' consensus across all workshops regarding each objective and the overall methodology is provided below.

A. Objective: Long-Term Safe, Reliable Roadway

• It is crucial to consider economic and social impacts on the communities for both of the criteria to be considered for this objective.

Criteria: Road Closure

- All groups are comfortable with this metric and agreed that it makes sense.
- Avoiding long-term road closure is extremely important to preserve access to schools, businesses, tribal offices, and public safety / health services.
- What is the duration of closure used in the metric? It might be useful to differentiate short-term and long-term closures.
- Closures should be kept as brief as possible, ideally less than one week; longer than that is a significant concern.

Criteria: Traffic Mobility

• All groups agreed that they had no concerns regarding this as a useful metric.

- This criteria is key to identifying the most sustainable alternative that will avoid the likelihood of lane reduction and the associate impact on travel time. The frequency of traffic mobility impact is important to consider. An additional performance metric might be the percentage of time that lane reductions would be likely. This impacts the ongoing maintenance and economic objectives as well.
- Consider whether alternatives are in landslide areas since most lane reductions occur due to landslides. This metric is related to natural resources impacts due to associated sediment which may impact watersheds.

B. Objective: Reduce Maintenance Costs

Criteria: Maintenance Cost

- All groups agreed this was a good and important performance measure to be used moving forward.
- A baseline for benchmarking should be set based on current maintenance costs.
- Maintenance cost is also affected by the traffic mobility criterion for the Long-Term Safe, Reliable Roadway objective.

C. Objective: Protect the Economy

• "Protect the economy" seems like an odd way to characterize the objective; it's more related to feasibility of the project and responsible stewardship of resources.

Criteria: Capital Costs

- All groups agreed that this is a useful and straightforward metric.
- Consider adding the duration of construction as a metric.

Criteria: Mitigation Costs

- Important to focus on mitigation, which may be a make-or-break for the process. More mitigation creates less litigation, which may equal quicker implementation.
- Crucial to ensure that this metric will not be used to avoid the full cost of mitigation, and therefore incentivize doing minimal mitigation, which would externalize the cost onto the environment.
- Consider how to measure mitigation costs beyond fiscal concerns, including socioeconomic, environmental and cultural impacts. Some alternatives may include extra mitigation costs or challenges due to impacts such as old growth tree loss that are difficult to assign a dollar amount to or to mitigate. It may be necessary to consider how remaining resources might help mitigate for the loss of natural resources.
- Consider avoiding cultural resources to greatest extent possible rather than mitigation.
- Additional costs that should be included in calculating mitigation costs include: purchase
 of off-site land to mitigate for loss of wetlands; the cost of monitoring any mitigation;
 removing or creating new uses for the existing roadway, and maintenance costs for
 these new uses.

Criteria: Litigation Costs

- An important consideration that is complex to predict or adequately estimate. How will litigation costs be gauged (based on historic cases or on projections)? Ranking alternatives as high / medium / low risk for litigation may be a sufficiently meaningful criterion for this objective.
- In addition to the cost of the litigation itself, delays caused by litigation would also escalate construction costs over passing years, increase time for project completion and therefore affect project feasibility as well.
- Mitigation and litigation may not be mutually exclusive. Although there are other criteria that may determine or influence litigation, must consider that minimal mitigation may cause the project to wind up in court; substantial mitigation planned at the start (as possible under the CEQA process) will help avoid litigation delays.
- Continuing the current inclusive, trusted process, with good communications, meaningful consultations with tribes, making and fulfilling front-end agreements (where geology allows) may help avoid litigation. All stakeholders want a project that happens sooner rather than later and works for all.

D. Objective: Protect Natural Resources

- Need to specify considering impacts on water / aquatic resources. Criteria might include number of stream crossings; cut-and-fill volumes and associated risk of sedimentation; potential to fill wetlands. Must also consider impact on aquatic habitats, whether directly, through downstream impacts, or through risk of sediment delivery to stream system from watercourse crossings. This is a complex measure that is influenced by many factors.
- Consider amounts of cut and fill material to be deposited within project area or moved elsewhere, and the associated impacts including environmental, wildlife habitat and connectivity, edge effects, construction traffic and air quality.
- Natural resources fall under cultural resources for tribes. Must consider each impacted area's significance to tribes and its link to cultural resource value.

Criteria: Trees/Forests

- Should measure acres directly impacted.
- This criteria also affects habitat for plants and animal species.

Performance Measure: Old growth redwood forest (acres)

- This criteria will be the biggest driver of controversy that could derail the project. It will also be a primary metric for habitat and other impacts.
- Impacts and a qualitative assessment of the old growth redwood forest to be impacted must be considered beyond just acreage. This includes size of trees (since the public is responsive to big trees regardless of age); whether the acres are continuous; long-term impacts to the health of trees located along the edges of new roads; effects on water quality and habitat; and loss of carbon sequestration. Characteristics of old growth forest that are lost or impacted will need to be compared to any candidate "old growth" forest that may be considered as mitigation habitat. It will likely be necessary to measure and assess every tree.

• Old growth redwood wood from removed trees should be given to the tribes.

Performance Measures: Young growth / mixed forest (acres); Mature mixed coniferous forest (acres); Other types, i.e. coastal scrub (acres)

- How is the distinction between young and mature forest defined?
- Mixing forest type and habitat types is confusing; suggest capturing "mature forest" in habitat acres only.

Criteria: Habitat

- Important to consider impacts on multiple species, both animals and plants, particularly sensitive species; might be missing something by focusing only on specific protected species. Consider whether some umbrella species can be identified to capture habitats that are essential to many different species.
- Environmentally sensitive habitat areas must be protected. Will need to make qualitative assessments beyond just acreage to determine habitat value for different species. Mitigation may include adding protections such as purchasing lands with similar habitats.

Performance Measure: Marbled murrelet habitat (acres); Northern spotted owl habitat (acres)

• No comments specific to these performance measures.

Performance Measure: Marten/fisher habitat (acres)

• These two species have different habitat requirements, so they should be considered in separate performance measures.

Criteria: Wildlife Connectivity

- Connectivity is an important criteria.
- Consider the ability of each alternative to incorporate migration corridors or wildlife crossing features, and its impacts on permeability for wildlife movement, which may vary across species. Also remember to consider water habitat connectivity.

Criteria: Recreational Resources

- Important to maintain access and connectivity to these resources. Include consideration
 of impacts to amenities such as vista points and parking lots and to tribal / culturally
 valuable routes.
- This criterion is easily mitigated, providing many opportunities to improve access and recreational facilities, leaving the impacted resources better than before.

E. Objective: Protect Cultural Resources

Criteria: Cultural Resources

• Determining impacts on cultural resources requires close coordination with the tribes within the cultural resources working group.

- Not all sites have equal value, and their value is influenced by many factors. Possible approaches include categorizing or ranking sites by high / medium / low risk but must go deeper than standard archeological information to assess ethnographic significate. Tribal input is required to clarify how they assign cultural resource values, which may include holistic significance of sites and how sites relate to one another; access and connectivity to sites and cultural trails; mythological connections to specific locations; cultural significance of natural resources (e.g., plant species, fisheries). May not be able to specify precise considerations of cultural value.
- Again, this is strongly related to mitigation and its potential costs. High / medium / low assessment of risk may not provide enough detail to assess mitigation. Consider avoiding cultural resource impacts as much as possible rather than mitigation.

F. Comments on Overall Process and Methodology

- The "big nasties" that are most likely to be controversial and "blow up" the project—e.g., impacts to old growth redwoods—must be heavily weighted as drivers for decision making. Doing so may help clearly eliminate some alternatives.
- Consider the most sustainable alignment with least resource impacts, but must factor in cost to build, since a low-impact but very high-cost alternative might not be feasible.
- Concerned about the lack of updated information regarding the geotechnical risks; it's difficult to assess criteria, impacts and needs or eliminate alternatives without this.
- Additional metrics and criteria suggested included:
 - Consider time needed to adjust if running into complications once project is started. This will impact several of the objectives and associated criteria, including traffic mobility and capital costs.
 - Consider how well alternatives would accommodate multi-modal travel (e.g., bike travel), as this relates to equity.
- Questions asked regarding: when the number of alternatives for further may be reduced; getting more information on other working groups' activities and input; opportunities for accelerating process.

G. Polling on Level of Support

The level of support for the overall process as described was neutral or greater across all four workshops, with the exception of a single "somewhat unsupportive" response from the Huffman Stakeholder group. There were no responses of "do not support." In each case, the percentage of those who were either highly or somewhat supportive was greater than the percentage of those who were neutral. The highest level of agreement was among Partner group members, who were 100% highly supportive.

The level of support for the revisions to objectives as discussed for participants across all four groups was much the same: neutral or greater, with the exception of a single "somewhat unsupportive" response for revisions discussed to the Objective: Protect the Economy from the Huffman Stakeholder group. There were no responses of "not supportive – revisions do not address my concerns." In all cases, the percentage of those who were either highly or somewhat supportive was equal to or greater than the percentage of those were who were

neutral. Again, the highest level of agreement was among Partner group members, who were 100% highly supportive of the revisions discussed for all five objectives.



Alternatives Assessment – Workshop #1 Cultural Resources Working Group Monday, December 14, 2020 1:00 p.m. – 3:00 p.m.

Biological Resources Working Group Tuesday, December 15, 2020 1:00 p.m. – 3:00 p.m.

Partner Working Group Wednesday, December 16, 2020 9:00 p.m. – 11:00 a.m.

Huffman Stakeholder Group Thursday, December 17, 2020 1:00 p.m. – 3:00 p.m.

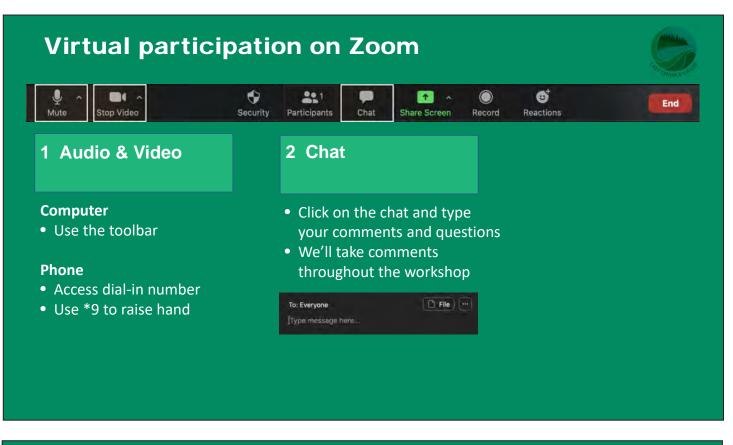
Торіс	Speaker	Discussion Tool
I. Welcome and Introductions	Joan Chaplick, MIG Jaime Matteoli, Caltrans	
II. Alternatives Analysis Process and Input	Jaime Matteoli	
III. Project Need, Purpose and History of Alternatives	Jaime Matteoli	
IV. Proposed Methodology and Criteria	Dina Potter, HNTB	Chat and Raise Hands
V. Review of Criteria by Objective	Joan Chaplick, MIG All participants	Chat and Raise Hands
VI. Level of Support for Criteria by Objective	Joan Chaplick, MIG All participants	Polling, Chat and Raise Hands
VII. Next Steps and Closing Comments	Jaime Matteoli	





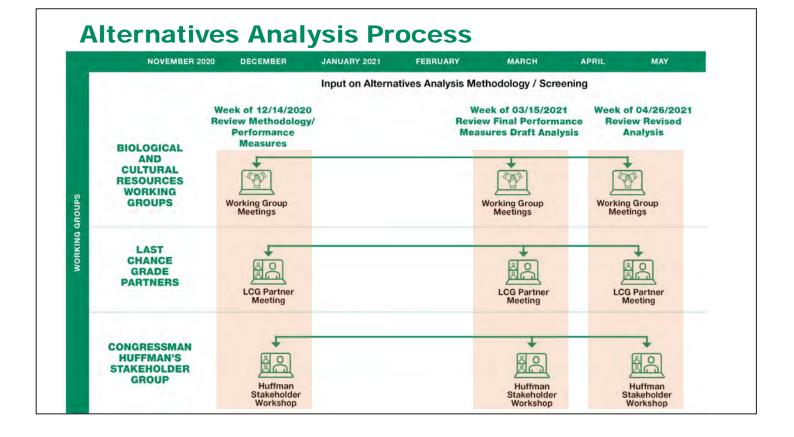
Meeting Purpose

- Get stakeholder input on the process for assessing the alternatives
- Conduct a transparent and defensible process
- In today's meeting, we will:
 - Describe the approach and methodology
 - Get your input on the criteria and performance metrics that will be used
 - Gauge the level of support for the process and the comments we have discussed



					Stop Video	Mute
					ipants	Part
	' window	cipants	the part		t icon on the t 'Raise Han	
					l Kaise Han	Ser
					Participants (2)	
					 /lar Hayden (me)	SH
				20	Participants (2) /lar Hayden (me)	v SH

Workshop Agenda + Input Opportunities Welcome and Introductions Alternatives analysis process and input Questions via chat Project need, purpose, and history of alternatives Questions via chat Proposed criteria and proposed performance measures Discussion and comments via chat, with digital note taking Discussion and comments via chat, with digital note taking Polling on level of agreement with proposed revisions Summary and Next Steps





Project Timeline ENVIRONMENTAL PHASE DESIGN PHASE CONSTRUCTION 23 لتها ~ C Environmental Public r0 Permits Alternatives Environmental A Hearing $(\checkmark$ Analysis and Engineering Environmental Draft Begin Final (\$) Studies Environmental Construction Reviews and Environmental 公 Purchase Studies for Document Document * **Real Estate** Preferred Identify Alternative Scoping Telephone Preferred Ha Town Hall Meeting Alternative Final Design 2020 2021 2022 2023 2024-2025 2026 2031

Project Need

Landslides and road failure at LCG have been an ongoing problem for decades. A long-term sustainable solution at LCG is needed for the following reasons:

- Economic ramifications of a long-term failure;
- Risk of delay/ detour to traveling public;
- Increasing maintenance costs and;
- Increase in frequency and severity of large storm events caused by climate change



BALANCING

PROJECT NEEDS

MAINTAINING PARTNERSHIPS

Project Purpose

The purpose of this project is to develop a long-term solution to the instability and potential roadway failure at LCG.

The project will consider alternatives that:

- Provide a more reliable connection,
- Reduce maintenance costs, and
- Protect the economy, natural resources, and cultural resources.

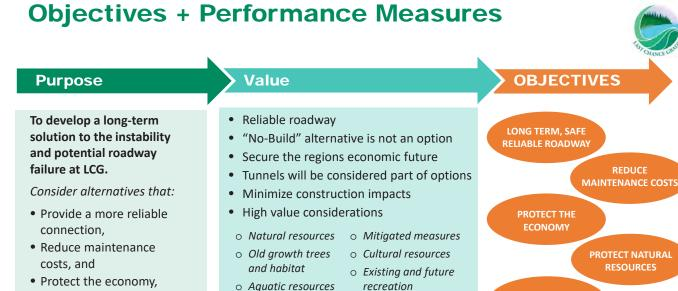


Sunday night on LCG

History of Alternatives

- 2015 Feasibility Study considered 14 alternatives and rejected eight
- 2016 Project Study Report considered six alternatives
- 2018 Risk Assessment added alternatives L and X
- 2018 Value Analysis rejected alternatives C3, C4 and C5
- 2019 Project Study Report Addendum added alternatives G1 and G2
- 2020 Seven build alternatives will be assessed and evaluated





opportunities

o Aesthetics

natural resources, and cultural resources

- Aquatic resources
- o Wildlife
- Restoration
- potential

PROTECT CULTURAL RESOURCES

Caltrans District 1 Last Chance Grade Alternatives Assessment Workshop #1, December 2020—Summary of Results Appendix A: Workshop Materials

Long-Term Safe, Reliable Roadway

Criteria	Performance Measure	How Measured
Road closure	Probability of long-term closure	Expert-based risk assessment including probability of deep ground displacement
Traffic mobility	Probability of lane reduction and mobility impact	Expert-based risk assessment including probability of unmitigable landslide activity / hydrogeological changes

Reduce Maintenance Costs

Criteria	Performance Measure	How Measured
Maintenance cost	Probability of increased maintenance costs	Expert-based risk assessment including probability of unmitigable earth movement

Protect the Economy							
Criteria	Performance Measure	How Measured					
Capital costs	Construction cost (millions)	Engineers' Order of Magnitude estimate					
Mitigation costs	Mitigation cost range (high / medium / low)	Expert environmental estimate with historical cost data					
Litigation costs	Risk of litigation (millions)	Risk based on costs of delay and level of potential controversy					

Protect Natural Resources

Criteria	Performance Measure	How Measured
	Old growth redwood forest (acres)	
Tueses / Ferreste	Mature mixed coniferous forest (acres)	Aerials / field review
Trees / Forests	Young growth / mixed forest (acres)	information
	Other types, i.e., coastal scrub (acres)	
	Marbled murrelet habitat (acres)	
Habitat	Marten/fisher habitat (acres)	Aerials / existing reports
	Northern spotted owl habitat (acres)	
Wildlife connectivity	New habitat islands generated (acres)	Aerials
Recreational resources	Number and type of sites / trails affected	Aerials / LiDAR

Protect Cultural Resources

Criteria	Performance Measure	How Measured
Cultural resources	Expert assessment of risk	Record search and pedestrian survey

Discussion of Criteria and Performance Measures by Objective



• Review the suggested criteria and metrics for each objective

Consider the following:

- Do these criteria reflect what is valued?
- Are there any gaps or duplicates?
- Do the performance measures quantify what is important to assess this criteria?
- Should any of these be weighted much higher than others?

Discussion

Polling on Overall Methodology

- What is your level of support for the overall process that has been described today?
 - Highly supportive
 - Somewhat supportive
 - Neutral
 - Somewhat unsupportive
 - Do not support

Polling on Each Objective

- The poll is anonymous and is is not a binding vote. Its purpose is intended as a way to gauge general support for the comments that were discussed.
- To what degree do you support the revisions as discussed?
- Levels of Support:
 - Highly supportive
 - Somewhat supportive
 - Neutral
 - Somewhat unsupportive
 - Not supportive revisions do not address my concerns

Next Steps and Next Meeting

- Meeting format is being replicated with all four groups
- Project Team will collectively review feedback and refine the methodology accordingly
- Project Team will apply the refined methodology will be applied to the alternatives and present the results for discussion at the next meeting
- Next workshop will be scheduled during the week of March 15

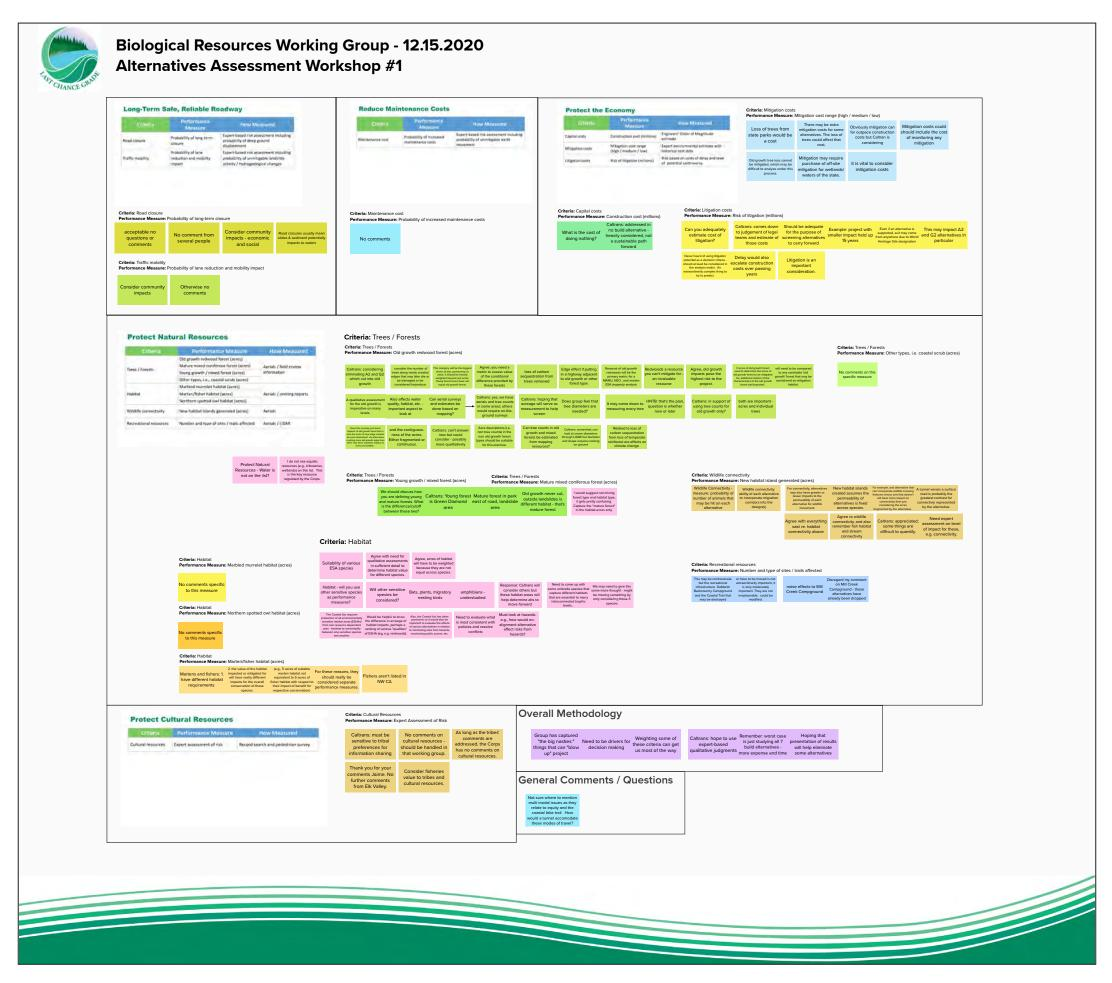


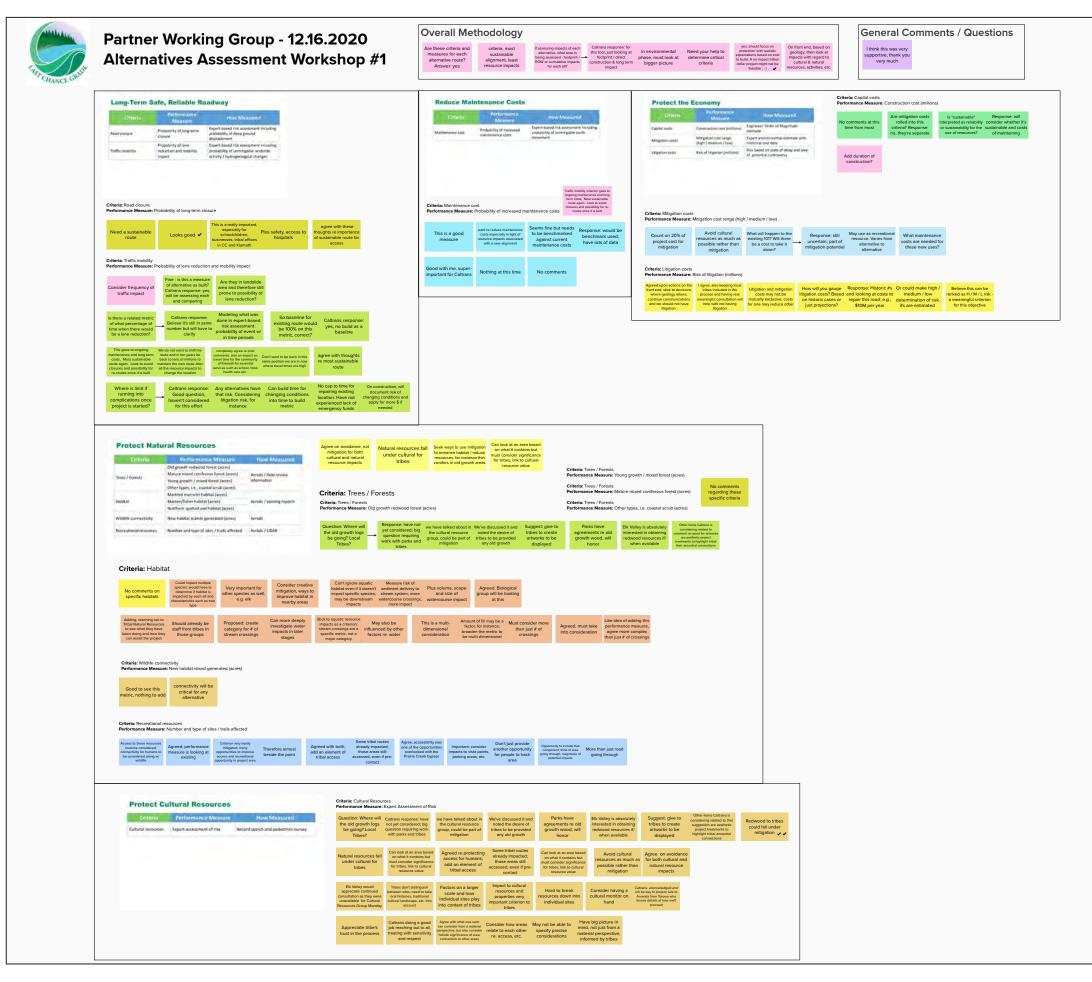


Appendix B: Workshop Results

	Cultural Resources Working	Caltrans asks: will we the participation of Tribes in Of valuer can	
RADE	Alternatives Assessment We	orkshop #1	Would be valuable Costs beyond just with the
	Kong-Term Safe, Reliable Roadway Reformatical Messare How Messare/ Messare How Messare/ Messare Read closure Performatical Messare How Messare/ Messare How Messare/ Messare Read closure Performatical Messare How Messare/ Messare How Messare/ Messare Read closure Performatical Messare How Messare Performatical Messare Performatical Messare Tailfic mobility messare Specific Messare Specific Messare Specific Messare	Produce Maintenance Costs Ordens Product the Economy Maintenance cost Product in ansate Maintenance cost	astimare Expert environmental estimate wan Netonicar cost data
		Criteria: Maintenance cost Performance Measure: Probability of Increased maintenance costs maintenance costs should be a performance measure moving forward Thumbs up ✓ Thumbs up ✓ Criteria: Capital costs Performance Measure: Construction cost (million up Criteria: Liligation costs Performance Measure: Risk of Itigation (million No comments	no concerns. However I'm waiting for some socioeconomic costs other indirect costs to see if they are considered later concerns
	Criterio Parformance Meabure How Measured Origonol Ole growth redwood firms (acres) Arrist / field review : information Thes / Forestr Manuer mide conference stock (acres) Arrist / field review : information Objer provide diversities (acres) Arrist / field review : Manuer mide conference stock (acres) Arrist / field review : information Habitat Manuer (field murcher habitat (acres) Aerist / existing reports: Romtinen usorted on Mabitat (acres) Widtbe connectivity New fieldstall Manuer (acres) Aerists	Criteria: Trees / Forests Criteria: Trees / Forests Performance Measure: Old growth redwood forest (acres) Just by acres? Or by trees? Using the second	Criteria: Trees / Forests. Performance Measure: Other types, Le. coastal scrub (acres) By adding "other types" you seem to cover all types
	Recreational resources Number and type of sites / trails affected Aerials / UDAM	Consider changing what about plant Again, plants may be Will any new Th	Jumber and type of sites / trails affected his seems to speak Read originally unseed to speak Read originally
		measurements on Ur both trees and communities not cultural resources as opportunities be to added? trees wellands, etc well added?	existing sites 1 trails Created to accurate, only those resources
	Protect Cultural Resources Orientime Performance Measure How Measured Cultural resources Expert assessment of risk Record search and pedestrian survey	Performance Measure: Expert Assessment of Risk	Pankings may be too difficult Tribes may object to subjective: but sites May be able to look at tity sites being ranked do not have equal acreage value cost, timeline, etc.
		to tate al info and asign to the solution ship anoung can only be scheved. Group has been well as group, info v a high medium low communication communication doing well so far value?	ections to have a feature and have a share a feature information
		Another approach: Takes distance to Only a few areas are analysis; also useful Could be helpful with that	rtypes of sites t need to be red, harder to





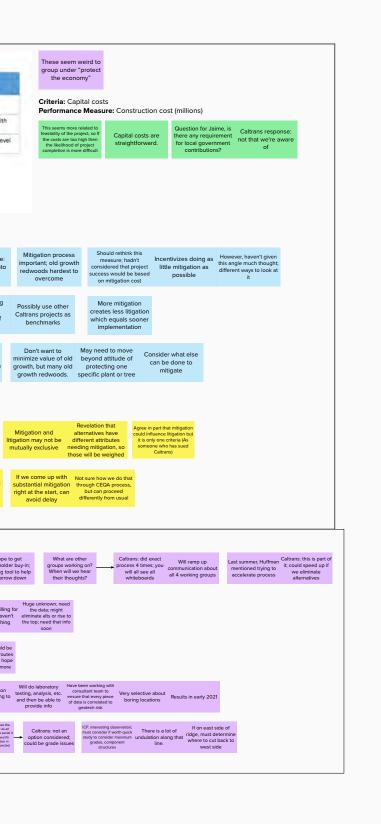




Huffman Stakeholder Group - 12.17.2020 Alternatives Assessment Workshop #1

Ove	Overall Methodology								
behind more e info p	ns we're always on info; would be ffective if we had rior to meetings . geotechnical)								

						Reduce Ma	aintenance Costs			Protect t	he Economy			
Long-Term	Safe, Reliable Ro	badway	These 2 criteria a			Dritoria	Performance Measure	How Measured		Criteria	Perform		How Me	easured
Griteria	Performance Measure	How Measured	metrics make ser	se.		Maintenance cost	Probability of increased maintenance costs	Expert-based risk assessment includi probability of unmitigable earth movement.	n8	Capital costs	Measu Construction cost	t (millions) E	ngineers' Order of N	Magnitude
Road closure	Probability of long-term closure	Expert-based risk assessment inc probability of deep ground displacement	cluding							Mitigation costs	Mitigation cost ra	e	stimate spert environmental	al estimate w
affic mobility	Probability of lane reduction and mobility	Expert-based risk assessment inc probability of unmitigable landsi									(high / medium /	P	storical cost data isk based on costs o	of delay and l
	impact	activity / hydrogeological change	5							Litigation costs	Risk of litigation (f potential controve	
						Criteria: Maintenance Performance Measur	cost e: Probability of increased m	aintenance costs						
iteria: Road closure rformance Measure	Probability of long-term cl		at is the duration of Caltrans: not certa		Might be good to	No comment	This seems like a smart criteria/performance measure. We can seeming! keep the current road oper but the long-term upkeep	4		Criteria: Mitigatior	n costs sure: Mitigation cost ra	range (high / J	medium / low)	
Makes sense ✔	No comment	These 2 criteria and the metrics make sense. the	and the data don't Cattrans: not certa "closure" used in metric? They make se, just wondering.	ely a appropriate an	d differentiate short	Increased from what? N sure if increase is the rig way to phrase, but havin	ht maintonance sests for one	h using that as as		Could occur to sway one a higher than another: for Caltrans to declare cost of	at Could choose to limit mitigation. important f not to assume we'll use this to avoid full cost of	That woul externalize cos	ld Caltra st onto → will pu	
rans asks: Does a eek make sense?	I would be concerne → of long term of more than 1 week	d Short term 1 week or less long term longer than 1 week	s there a way to keep closure to part of a day period?	er if not		maintenance costs a consideration is key	maintenance costs will serve as a baseline.			some degree of possibilit	y mitigation It is something we must		Mitia	that gation is a big
ia: Traffic mobility mance Measure	, Probability of lane reducti	on and mobility impact				0.000.000.000	ultural Resourc			Agree that mitigation will b make-or-break; must put i forefront, not have it be elephant in room	n undorstand what it	out of geo studies.	at comes foo hope that some alts mea	cus; how to asure cost of nitigation?
seems less importan long-term closure. W e lived with this as the rmal" for a while now deal, but not the wors	e					Criteria Cultural resources	Expert assessment of risk			How would you put dollar amount on mitigation?	a different #s of tree, would you use an amount per tree? How	Caltrans: noted old growth tree mitigatible; will best to determ M / L	e is not apples to spending mitigate, con	a can't compare to oranges. If g too much to nsider spending avoid impact
						Criteria: Cultural Re				Criteria: Litigation			ins	stead
						Performance Meas	ure: Expert Assessment of R	isk		Performance Mea	sure: Risk of litigation ((millions)		
						Where are cultur	Caltrans: develope	d Will tap tribal knowledge, Sha	ring only what	I think risk of litigation	Caltrans: yes,			
						trails included	vill share	d Will tap tribal knowledge, Shi gs, must rely on that as most tribes important input	ring only what are comfortable sharing	I think risk of litigation could be both a financial cost but also a cost of time for project completion		Mitigation is go determine litiç	oing to That is the gation the o	
							rn Huffman group out the loop on this	gs, must rely on that as most tribes important input	are comfortable	could be both a financial cost but also a cost of time for project	discussing cost of greater time to complete project Important point; perhaps most important. Value	determine litic All of us war project that ha	nt a ppens if only botto will with a will be to will with a set of the other of the other	day the tipping point
						trails included I will wait to lear more from what ci from the CR grou	rn Huffman group out the loop on this	gs, must rely on that as most tribes important input	are comfortable	could be both a financial cost but also a cost of time for project completion Good point that this cost is less about dollars than about time and project feasibility.	discussing cost of greater time to complete project	All of us war project that ha sooner than lat works for a	nt a ppens all This will be to if only botto will wine	day the lipping point; om-line miligation nd up in court
Protect N Criteria	the second	nce Measure Hov	Cri	t eria: Trees / For anta: Trees / Forests orman com Measure: Old grd	ests wth redwood forest (acres)	trails included I will wait to lear more from what ci from the CR grou	rn Huffman group out the loop on this	gs, must rely on that as most tribes important input	intry	could be both a financial cost but also a cost of time for project completion Good point that this cost is less about dollars than about time and project feasibility.	discussing cost of greater time to complete project Important point; perhaps most important Value Congressman Huffman's process	determine litig All of us war project that ha sooner than lat works for a mments have same alts;	nt a ppens all This will be to if only botto will wine	day the tipping point on-line miligation nd up in court ions fully by take of buildin stake
Criteria	Performat Old growth redwood Mature mixed conife Young growth / mixe Other types, i.e., coa	rous forest (acres) rous forest (acres) d forest (acres) informat stal scrub (acres)	v Measured Per Per field review C	ria: Trees / Forests ormance Measure: Old gro d growth can be fects, not just by cutting for an tree chang for an tree chang for an	with redwood forest (acres) tance, on Hwy 101 we of Giants show lie off due to the sin ground water a mbient moisture back 50-100 fer	4 lane ny old ave died et. Deed	Huffman group out mame up. Huffman group out the loop on this criteria	S. must rely on that as most tribes important input	intry	could be both a financial cost but also a cost of time for project completion Good point that this cost is less about dollars than about time and project feasibility.	discussing cost of greater time to complete project Important point; perhaps most important. Value Congressman Huffman's process Ceneral Com Late coming to this group, playing catch- up. Project in 1980's Start planned with more Start	determine litig All of us wai project that ha sooner than lat works for i mments have same alts; down?	And the second s	day the tipping point om-line mitigation om-line mitigation om-line mitigation of builty by Ht staket of builty by Ht staket of builty by Ht staket of builty by Ht
	Performat Old growth redwood Mature mixed conift Young growth / mixe Other types, i.e., coa Marbled murrelet h Marten/fisher habit	If orest (acres) forest (acres) forest (acres) orus forest (acres) of orest (acres) informat informat informat informat informat informat informat informat informat informat Acrials / Acrials /	v Measured Per field review Dr field review ht existing reports	ria: Trees / Forests ormance Measure: Old gro d growth can be fects, not just by cutting for an tree chang for an tree chang for an	with redwood forest (acres) tance, on Hwy 101 That area is a hwy and mari is off due to the	4 lane ny old ave died et. Deed	 Ist at other meeting will share Huffman group out the loop on this critteria Old growth redwood i going to be the key to 	 must rely on that as most tribes important input of Criteria: Wildlife connect Performance Measure: I Habitat continuity/ performance is an 	ivity kew habitat island genera Glad to see	could be both a financial cost but also a cost of time for project completion Good point that this cost is less about dollars than about time and project feasibility.	discussing cost of greater time to complete project Important point, perhaps most important Value Congressman Huffman's process	determine litig All of us wai project that ha sooner than lat works for i mments have same alts; down?	nt a ppens the of the o	day the tipping point- mine mitigation of the tipping of the tipping point- ind up in court itous the tipping point- ind up in court the tipping point- tipping point- the tipping point
Criteria Trees / Forests	Performat Old growth redwood Mature mixed confif Young growth / mixe Other types, i.e., co Marbied murrelet h Marten/fisher habit. Northern spotted ov	Iceres (acres) forest (acres) oross forest (acres) d forest (acres) informat stal acrob (acres) bitat (acres) kt (acres) Aerials / d habitat (acres)	V Measured Cri field review tion b existing reports Cri Period	erla: Trees / Forests ormance Measure: Old gr d growth can be frees, not just by cutting. erla: Trees / Forests ormance Measure: Mature	with redwood forest (acres) tance, on Hwy 101 we of Giants show lie off due to the sin ground water a mbient moisture back 50-100 fer	4 lane ny old ave died et. Deed	 Ist at other meeting will share Huffman group out the loop on this critteria Old growth redwood i going to be the key to 	S. must rely on that as most tribes important input	ivity swith see the set of the se	could be both a financial cost but also a cost of time for project completion Good point that this cost is less about dollars than about time and project feasibility.	discussing cost of greater time to complete project Important point, penthaps most important. Value Congressman Huffman's process Centre Congressman Huffman's process Congressman Huffman's Congressman Huffman's process Congressman Huffman's Congressman Huffman's Congressman Huffman's Congressman Huffman's Congressman Huffman's Congressman Huffman's Congressman Huffman's Congressman Huffman's Process Congressman Huffman's Congressman Huffman's Co	determine litig All of us wai project that ha sooner than lat works for i mments have same alts; down?	ation the of the office	day the tipping poin om-line mitgain om-line mitgain om-line mitgain of of of s tully by H tully by H tully by H tatke of buildi us r Have been d 4 months; heard any Hoping we we
Criteria Trees / Forests Habitat Wildlife connectivit	Performat Old growth redwood Mature mixed confit Young growth / mixe Other types, i.e., coo Matbied murrelet h Maten/fisher habit Northern spotted ov y New habitat islands	Iceres (acres) forest (acres) oross forest (acres) d forest (acres) informat stal acrob (acres) bitat (acres) kt (acres) Aerials / d habitat (acres)	v Measured Cri Per field review tion h existing reports Cri Per Cri	eria: Trees / Forests ormance Measure: Old grow d growth can be frees, not just by cutting. eria: Trees / Forests ormance Measure: Mature eria: Trees / Forests	with redwood forest (acres) tance, on Hwy 101 That area is a hwy and tartes hy sin ground water a mbent moisture waliability.	4 lane ny old ave died et. Deed	 Ist at other meeting will share Huffman group out the loop on this critteria Old growth redwood i going to be the key to 	S. must rely on that as most tribes important input	Ivity sharing Vity sew habitat Island genera Glad to see connectivity in them ources Jumber and type of sites . These two criteria makes	ted (acres) trails affected Generating new	discussing cost of greater time to complete project Important point; perhaps most important Value Congressman Huffmans process Geeneral Coom group, playing catch- up. Project in 1980s planned with more embankment than up.	determine litig All of us war project that ha sooner than lat works for a mments have same alts; en will we drill down? trad looking for posel sites right yhon needed tars: wort have	the of the officient officient officient of the officient of	day the tipping poin metine mitgan metine mitgan dup in court tipping poin metine mitgan dup in court tipping poin table to the tipping poin table to the tipping poin table to the tipping point table to the tipping table to the tipping point table to the tipping table to the tipping point table to the tipping tabl
Criteria Trees / Forests Habitat Wildlife connectivit	Performat Old growth redwood Mature mixed confit Young growth / mixe Other types, i.e., coo Matbied murrelet h Maten/fisher habit Northern spotted ov y New habitat islands	Ince Measure How forest (acres) Aeriaks / d forest (acres) informat stal scrub (acres) bibliat (acres) it (acres) Aeriaks / d habitat (acres) generated (acres) Aeriaks	V Merasured Cri Per Vield review tion Cri Vesisting reports Cri Per Viudan Cri Cri	aria: Trees / Forests ormance Measure: Old growth can be med by adjacent cutting. Adjacent ormance Measure: Mature eria: Trees / Forests ormance Measure: Young aria: Trees / Forests	with redwood forest (acres) tance, on Hwy 101 tance, on Gaints show or good water of good water wavelability. mixed coniferous forest (acres)	4 lane ny old ave died et. Deed	 Ist at other meeting will share Huffman group out the loop on this critteria Old growth redwood i going to be the key to 	S. must rely on that as most tribes important input Criteria: Wildlife connect Performance Measure: I Habitat continuity/ performance is an important, abelt harden, abelt harden Criteria: Recreational res Performance Measure: N new access can be more	Ivity Ivity New habitat Island general Glad to see connectivity in there ources Iumbers and type of sites.	could be both a financial cost but also a cost of time for project completion Good point that this cost is less about dollars than about time and project feasibility. ted (acres)	discussing cost of greater time to complete project Important point, eschaps most important Value Congressman Huffmans process Center and the second process Center and the second group, playing catch- up. Project in 1980s planned with more embankment than up. Start strugging to confirm studging to confirm studging to confirm studging to confirm studging to confirm sugging	determine litig	the a ppenso ter and all and The will be a provide the second well will will will be a second and a second a	day the topping point om-line mitigation of up in court ions fully by table to identify that worh work heard any Hoping we won able to identify that worh twack that will tell us In data collect
Criteria Trees / Forests Habitat Wildlife connectivit Recreational resour think consideration of water (stormwate unoff, erosion, stree	Performat Cild growth redwood Mature mixed confit Young growth / mixe Other types, i.e., co Marbied murrelet h Marten/fisher habit. Northern spotted ov New habitat islands cess Number and type of S Also wondering why r sensible plants sent there are moved aced NB	Ce Measure How forest (acres) forest (acres) forest (acres) d forest (acres) d forest (acres) d forest (acres) forest forest (acres) forest (ac	Mitrasured Cri Per field review tion /existing reports Cri Per /sisting reports Cri Per fulDAR Cri Per Agree with adding an nyatic criteria as discussed No cri Per Agree with adding an setsedby feedmentation Criteria	aria: Trees / Forests ormance Measure: Old growth can be med by adjacent cutting. Adjacent ormance Measure: Mature eria: Trees / Forests ormance Measure: Young aria: Trees / Forests	with redwood forest (acres) tance, on Hwy 101 The Glains show de of due to the signature due and the signature due wellability. mixed coniferous forest (acres) growth / mixed forest (acres)	4 lane ny old ave died et. Deed	 Ist at other meeting will share Huffman group out the loop on this critteria Old growth redwood i going to be the key to 	must rely on that as most tribes important input Criteria: Wildlife connect Performance is an Important, albelt harder to quantify, criteria Criteria: Recreational res Performance Measure: 1 Determine is an Important, albelt harder to quantify, criteria Criteria: Recreational res Performance Measure: 1 new access caesure to modelt better so dual for modelt better so dual for mod	Ivity Ivity New habitat Island general Glad to see connectivity in there ources Iumbers and type of sites.	could be both a financial cost but also a cost of time for project completion Good point that this cost is less about dollars than about time and project feasibility. ted (acres) trails affected Generating new habitat islands would not guarantee increased wildlife	discussing cost of greater time to complete project Important point, penhaps most important Value Congressman Huffman's process Congressman Huffman's process Congressman Huffman's process Congressman Huffman's process Congressman Huffman's process Congressman Huffman's process Congressman Huffman's process Congressman Huffman's group, playing catch up. Congressman Huffman's studies and silpouts studies and silpouts studies and silpouts studies and silpouts that compactd, still studging to confirm studging to confirm studge to the study studies on garessite metaded on aggressite versited on study september	determine litig	the a ppensor is rand and a ppensor is rand birowybetto will wind is rand cattrans: hopeful of attrans: hopeful attrans: hop	day the topping point mon-line mitigation of up in court ionns fully by Hully by Have been di 4 months, t 4 months
Criteris Trees / Forests Habitat Wildlife connectivit Recreational resour hink consideration fuels (stormwate be included.	Performat Gld growth redwood Mature mixed confit Young growth mixe Other types, i.e., co Matron/lisher habit Morther spotted ov New habitat islands S Also wondering why sensitive plants aren's there are may areas of NR	Ce Measure How forest (acres) rous forest (acres) dorest (acres) dorest (acres) dorest (acres) biblat (acres) biblat (acres) dorest (acres) dorest (acres) dorest (acres) dorest (acres) labelat (acres) labelat (acres) dorest (acres)	Measured Cri Per field review tion existing reports Cri Per fullAR Cri Per Cri Per	aria: Trees / Forests ormance Measure: Old grow med by adjacet and fects, not just by cutting. Aria: Trees / Forests ormance Measure: Young aria: Trees / Forests ormance Measure: Other to specific comments these measures	with redwood forest (acres) tance, on Hwy 101 That area is a we of Giants about a regulation target a regu	4 lane ny old ave died et. Deed	 Ist at other meeting will share Huffman group out the loop on this criteria Old growth redwood i going to be the key to 	must rely on that as most tribles important input Criteria: Wildlife connect Performance Measure: 1 Habitat continuity/ performance Measure: 1 Habitat continuity/ performance Measure: 1 Criteria: Recreational res Performance Guessure: 1 Magnetic and the second of the se	Vity even habitat island genera Glad to see connectivity in them ources fumber and type of sites . These two criteria makes sense to me but fm curtous what measuring wildlife connectivity with across look like. Caltrans: developed st at other meetings,	could be both a financial cost but also a cost of time for project completion Good point that this cost is less about dollars than about time and project feasibility. ted (acres) trails affected Generating new habitat islands would not guarantee increased wildlife	discussing cost of greater time to complete project Important point, penhaps most important Value Congressman Huffman's process Congressman Huffman's process Congressman Huffman's process Congressman Huffman's process Congressman Huffman's process Congressman Huffman's process Congressman Huffman's process Congressman Huffman's group, playing catch up. Congressman Huffman's studies and silpouts studies and silpouts studies and silpouts studies and silpouts that compactd, still studging to confirm studging to confirm studge to the study studies on garessite metaded on aggressite versited on study september	determine litig	Antion the of the second secon	day the topping point om-line mitigation of up in cost it is to the topping top in the topping top in the topping topp
Criteris Trees / Forests Habitat Wildlife connectivit Recreational resour think consideration f water (stormwate think consideration, stree teration, etc.) shou be included.	Performat Cild growth redwood Mature mixed confit Young growth / mixe Other types, i.e., co. Marbeld murrelet h more model murrelet h marbeld murrelet	Ce Measure How forest (acres) forest (W Measured Cri Per // field review iso // sidd review // sidding reports // sidding reports // LUDAR Cri Per Agree with adding an nud streams rot ofippose there are // to dispose there are // to dispose there are // to dispose there are	Aria: Trees / Forests ormance Measure: Old gr med by adjacent fects, not jusk cutting. Aria: Trees / Forests ormance Measure: Young aria: Trees / Forests ormance Measure: Other t specific comments these measures these measures	with redwood forest (acres) tance, on Hwy 101 by of Gants show is in ground water wavelability. mixed coniferous forest (acres) growth / mixed forest (acres) ypes, i.e. coastal scrub (acres)	4 Iane more from what cu from the CR grow from the CR grow Thanks Mitigation process important; old grow redwoods hardest overcome	 Ist at other meeting will share Huffman group out the loop on this criteria Old growth redwood i going to be the key to 	must rely on that as most tribes important input Criteria: Wildlife connect Performance Measure: I Habitat continuity/ performance Measure: I Habitat continuity/ performance Measure: I Criteria: Recreational res Performance Measure: I Reveates can be noted make it betters of that the highway that "wall" for contentity both Where are cultural Where are cultural Where are cultural Criterias: Included? Onercreational heases The support of the suppor	Vity New habitat island genera Glad to see connectivity in them ources These two criteria makes sense to me but I'm curlous what measuring wildlife connectivity with acres took kew. Caltrans: developed st at other meetings, will share	could be both a financial cost but also a cost of time for project completion Good point that this cost is less about dollars than about time and project feasibility. ted (acres) trails affected Generating new habitat islands would not guarantee increased wildlife	discussing cost of greater time to complete project Important point, penhaps most important Value Congressman Huffman's process Congressman Huffman's process Congressman Huffman's process Congressman Huffman's process Congressman Huffman's process Congressman Huffman's process Congressman Huffman's process Congressman Huffman's group, playing catch up. Congressman Huffman's studies and silpouts studies and silpouts studies and silpouts studies and silpouts that compactd, still studging to confirm studging to confirm studge to the study studies on garessite metaded on aggressite versited on study september	determine litig	the a ppensor is rand and a ppensor is rand birowybetto will wind is rand contract. the solid birowybetto will wind is random contract. the solid birowybetto will determinent tootprint birowybetto and sories of meetings the solid birowybetto and sories of the solid birowybetto the sol	day the topping point om-line mitigation of up in cost it is to the topping top in the topping top in the topping topp



1. Overall Methodology: What is your level of	Highly su	upportive	Somewhat	t supportive	Neı	ıtral	Some	what	Do not	support	
support for the overall process that has been described today?	%	#	%	#	%	#	%	#	%	#	Total #
Cultural Resources Working Group	33%	2	50%	3	17%	1	0%	0	0%	0	6
Biological Resources Working Group	46%	6	23%	3	31%	4	0%	0	0%	0	13
LCG Partners	100%	6	0%	0	0%	0	0%	0	0%	0	6
Huffman Stakeholder Group	50%	5	40%	4	0%	0	10%	1	0%	0	10
2. Objective: Long-Term Safe, Reliable Roadway - To what degree do you support the revisions as	Highly su	upportive	Somewhat	t supportive	Neu	ıtral		ewhat portive	revision	portive - Is do not Iy concerns	Total #
discussed for the Objective: Long-Term Safe, Reliable Roadway?	%	#	%	#	%	#	%	#	%	#	
Cultural Resources Working Group	33%	2	17%	1	50%	3	0%	0	0%	0	6
Biological Resources Working Group	56%	9	25%	4	19%	3	0%	0	0%	0	16
LCG Partners	100%	6	0%	0	0%	0	0%	0	0%	0	6
Huffman Stakeholder Group	33%	3	44%	4	22%	2	0%	0	0%	0	9
3. Objective: Reduce Maintenance Costs - To what degree do you support the revisions as discussed for the Objective: Reduce Maintenance Costs?		upportive		t supportive		itral	unsup	what portive	revisior address m	portive - ns do not ny concerns	Total #
	%	#	%	#	%	#	%	#	%	#	_
Cultural Resources Working Group	33%	2	17%	1	50%	3	0%	0	0%	0	6
Biological Resources Working Group	36%	5	43%	6	21%	3	0%	0	0%	0	14
	100%	6	0%	0	0%	0	0% 0%	0	0%	0	6 9
LCG Partners	220/	2	220/	2	4 40/	4			0%	0	9
	22%	2	33%	3	44%	4	0%	0			
Huffman Stakeholder Group 4. Objective: Protect the Economy - To what degree do you support the revisions as discussed		2 upportive		3 t supportive		4 Itral	Some	ewhat portive	revision	portive - Is do not Iy concerns	Total #
Huffman Stakeholder Group 4. Objective: Protect the Economy - To what degree do you support the revisions as discussed						· · ·	Some	what	revision	is do not	Total #
Auffman Stakeholder Group A. Objective: Protect the Economy - To what degree do you support the revisions as discussed for the Objective: Protect the Economy?	Highly su	upportive	Somewhat	t supportive	Neu	ıtral	Some unsupj	ewhat portive	revision address m	is do not ny concerns	Total #
Huffman Stakeholder Group 4. Objective: Protect the Economy - To what degree do you support the revisions as discussed for the Objective: Protect the Economy? Cultural Resources Working Group	Highly su %	upportive #	Somewhat	t supportive #	Neu %	ıtral #	Some unsupj %	ewhat portive #	revision address m %	is do not y concerns #	
Huffman Stakeholder Group 4. Objective: Protect the Economy - To what	Highly su % 0%	upportive # 0	Somewhat % 50%	t supportive # 3	Neu % 50%	ıtral # 3	Some unsupj % 0%	ewhat portive # 0	revision address m % 0%	s do not y concerns # 0	6

5. Objective: Protect Natural Resources - To what degree do you support the revisions as discussed	Highly supportive		Somewhat supportive		Neutral		Somewhat unsupportive		Not sup revision address m	Total #	
for the Objective: Protect Natural Resources?	%	#	%	#	%	#	%	#	%	#	
Cultural Resources Working Group	0%	0	50%	3	50%	3	0%	0	0%	0	6
Biological Resources Working Group	27%	4	47%	7	27%	4	0%	0	0%	0	15
LCG Partners	100%	6	0%	0	0%	0	0%	0	0%	0	6
Huffman Stakeholder Group	38%	3	25%	2	38%	3	0%	0	0%	0	8
				_							
6. Objective: Protect Cultural Resources - To what degree do you support the revisions as discussed		ipportive		supportive		utral		ewhat portive	revision	portive - is do not iy concerns	Total #
6. Objective: Protect Cultural Resources - To what degree do you support the revisions as discussed									revision	is do not	Total #
6. Objective: Protect Cultural Resources - To what degree do you support the revisions as discussed for the Objective: Protect Cultural Resources?	Highly su	ipportive	Somewhat	supportive	Neu	ıtral	unsup	portive	revision address m	is do not y concerns	Total #
6. Objective: Protect Cultural Resources - To what degree do you support the revisions as discussed for the Objective: Protect Cultural Resources? Cultural Resources Working Group	Highly su %	ipportive #	Somewhat	t supportive #	Net %	utral #	unsup %	portive #	revision address m %	is do not y concerns #	
6. Objective: Protect Cultural Resources - To what degree do you support the revisions as discussed for the Objective: Protect Cultural Resources? Cultural Resources Working Group Biological Resources Working Group LCG Partners	Highly su % 0%	pportive # 0	Somewhat % 100%	supportive # 6	Net % 0%	utral # 0	unsup % 0%	portive # 0	revision address m % 0%	s do not y concerns # 0	6

B2. Workshop 2

Last Chance Grade Permanent Restoration Project Alternatives Analysis Methodology Workshop #2 Summary of Results

Submittal #029 April 2021



EA# 01-0F280 Project EFIS# 0115000099 Del Norte County, U.S. 101, PM 12.0/15.5





Table of Contents

I.	Intro	oduction2
	Wo	rkshop Purpose and Format2
	Wo	rkshop Attendance5
II.	Key	⁷ Findings5
	Α.	Results of the Alternatives Analysis
	В.	Overall Assessment Process7
	C.	Comments on Specific Metrics
		Operations
		Cultural Resources
		Natural Resources9
		Mitigation9
	D.	Highest Ranking Alternatives9
		Alternative X
		Alternative F10
	Ε.	Lower Ranking Alternatives11
		Alternatives A1 and A211
		Alternative L11
		Alternatives G1 and G211
III.	Ger	neral Findings11
IV.	Poll	ing on Level of Support11

Appendices

- A: Workshop Agenda and Presentation
- B: Alternatives Analysis Process Additional Information
- C: Workshop Attendance, Polling, and Whiteboard Results

I. Introduction

Workshop Purpose and Format

The Last Chance Grade (LCG) Permanent Restoration Project is a project proposed by the California Department of Transportation (Caltrans) to find a permanent solution to the instability and roadway failure on a 3-mile segment of U.S. Highway 101 in Del Norte County. As part of the process in selecting a safe and reliable long-term solution to this problem, Caltrans is conducting an alternatives analysis to determine if any of the seven build alternatives can be eliminated from further study. An alternatives analysis tool is being developed based on criteria and performance measures for the project's major objectives, which include providing a long-term safe and reliable roadway, reducing maintenance costs, and protecting the economy and natural and cultural resources.

Caltrans is hosting a series of workshops to solicit and refine LCG stakeholder input on the methodology and criteria. The purpose of each round of workshops is as follows:

- Workshop Round 1: Present initial alternatives analysis methodology and obtain initial stakeholder input. Based on stakeholder input, consider data needed to achieve each metric, determine whether another metric could serve as a proxy, or if the metric is useful in differentiating one alternative from another.
- Workshop Round 2: Discuss initial alternatives analysis results and recommended alternatives for further study using refined methodology and criteria. Assess further refinements to methodology and criteria based on stakeholder input.
- Workshop Round 3: Share the results of the final alternative analysis results and alternatives for further study completed using the refined criteria and methodology.

The structure of the process was to conduct the same workshop with each of the four working groups. These groups include:

- Cultural Resources Working Group: Members have responsibilities for cultural resources management.
- Biological Resources Working Group: Members have responsibilities for natural resource management and permitting.
- Last Chance Grade Partners: Members have land ownership and land management responsibilities.
- Congressman Huffman's Stakeholder Group: Members include representatives from local governments, tribal groups, businesses, agencies, and environmental groups who provide feedback to all the partners involved.

The first workshop of this series was conducted with each of the four working groups between December 14 and 17, 2020. Participants identified the metrics of greatest importance and identified additional metrics for consideration. The results of the workshops were documented in a summary report, dated February 2021, that was provided to workshop participants.

During the second round of workshops, which was again conducted with each of the four working groups between March 1 and 4, 2021, the project team presented the results of the

initial alternatives analysis using the refined methodology based on stakeholder input, an assessment of each alternative, and solicited stakeholder input on these results.

Workshop 3 will be scheduled in April 2021 and will most likely be convened as one workshop for all four working groups.

Some organizations are members of more than one working group and were welcome to participate in multiple meetings; however, if they were limited on time, they were encouraged to choose the group(s) in which they'd most like to share their views.

The workshops, three of which were held via Zoom and one using Webex, were designed to be interactive. Participants viewed a presentation (Appendix A) on the alternatives analysis process, purpose, and timeline, the value of screening alternatives prior to further study, highlights of the findings from Workshop 1, and preliminary results of the alternatives assessment.

The presentation explained the process whereby the alternatives were assessed. The analysis criteria and performance metrics were refined and grouped into categories based on stakeholder input during the initial round of workshops. These categories included:

- Core factors identified as most important across all working groups. These included major trees including old growth redwoods, construction costs, and mitigation costs, and were weighted most heavily in the analysis.
- Operational factors: road closure potential and cost to maintain
- Construction factors: time to construct, cut and fill amounts, etc.
- Natural resource factors: impacts on animals, vegetation, and waters

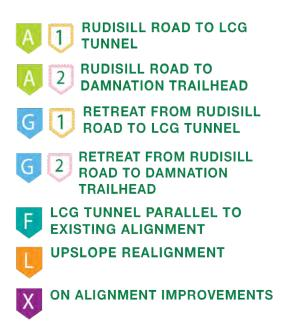
It should be noted that that two types of criteria and performance metrics were removed from consideration as part of the assessment tool. Metrics related to cultural resources were removed since the suggested metrics did not appropriately describe the resources and the resources will be discussed in greater detail during direct communications with Native American tribes in the area. There is also close alignment of cultural resources and natural resources. The performance metrics related to the risk of litigation were also removed. The project team found the metrics were highly speculative and did not speak to impacts which is the focus of the current assessment.

The Project Team developed numeric-based metrics and identified high, medium, and low risk ranges with corresponding color-coding in red, yellow, and green. The lowest scores, coded green, were considered most desirable in terms of each of the metrics. The performance of each alternative was assessed based on the metrics and assigned weighting. The team also varied the assigned weights for the metrics and tested the results to demonstrate how weighting variations could change the score. However, in several scenarios tested, while the scoring changed, the rank order by performance did not. Of the seven build scenarios currently under

consideration, Alternatives F and X consistently ranked highest; the A1 and A2 alternatives ranked strong in terms of operational factors but in the middle of the pack for all other factors; and Alternatives G1 and G2 consistently ranked low.

For more information on the alternatives, see the presentation reproduced in Appendix A. The proposed alignment maps and matrix showing how scores were assigned based on various combinations of factors and information on how the criteria were assessed are included in Appendix B.

The team demonstrated that based on the evaluation matrix, alternatives X and F scored higher and were likely to be carried forward for further study and the other alternatives dropped from consideration.



Upon stakeholder request, the project team provided more detailed information regarding the assessment process and results, including: how the criteria and performance metrics were refined; details regarding data collection methods; specific examples of how weighting variations would affect the results; maps showing construction and resource impact footprints for the different alternatives; and a chart comparing estimated tree removal counts by type for each of the alternatives.

Following the presentation, participants were asked to provide feedback, as well as ask any questions they might have regarding the alternatives assessment process and preliminary results.

Participants used the videoconferencing chat feature and spoken discussion to provide input. Their comments, along with information from the project team in response to their questions, were recorded on a digital whiteboard (Appendix B). Note that project information as represented in the digital whiteboard comments is not necessarily complete or presented with full context; it is intended to show the types of questions and comments shared and include a summarized record of the project team's responses to stakeholder questions and comments.

Following the discussion, participants were asked to identify their level of support for the alternatives assessment process and recommendations as discussed. Options for levels of support included: highly supportive, somewhat supportive, neutral, somewhat unsupportive, or do not support. It was emphasized that this was not intended to be a binding vote, but simply a way to get a sense of the general level of support for the process as discussed. The polling results are also included in Appendix B.

Workshop Attendance

In addition to Caltrans District 1 and project team staff, the following organizations were represented at the four workshops:

Cultural Resources Working Group California State Parks Elk Valley Rancheria Redwood National and State Parks Resighini Rancheria Tolowa Dee-Ni' Nation Tolowa Nation 	 Partner Working Group California State Parks Elk Valley Rancheria Redwood National and State Parks Tolowa Dee-Ni' Nation
 Biological Resources Working Group California Coastal Commission California State Parks National Park Service Resighini Rancheria State Water Resources Control Board US Army Corps of Engineers US Environmental Protection Agency US Fish and Wildlife Service 	 Huffman Stakeholder Group California State Parks Crescent City Crescent City-Del Norte Chamber of Commerce Del Norte County Board of Supervisors Del Norte Local Transportation Commission Environmental Protection Information Center (EPIC) Friends of Del Norte Green Diamond Resource Company Humboldt County Association of Governments Humboldt County Board of Supervisors Office of Representative Jared Huffman Redwood National and State Parks Resighini Rancheria

II. Key Findings

A. Results of the Alternatives Analysis

The following summarizes the preliminary results of the alternatives assessment that was shared with the participants.

The initial application of the criteria and performance metrics yielded the following assessment of each of the alternatives. The Project Team developed numeric metrics and identified ranges (high, medium, and low) with corresponding colors red, yellow, and green. High scores correlated with high impacts and were coded red. Scores in the medium range were coded yellow and low scores, considered most desirable, were coded green.

The project team assessed the performance of each alternative. The team also assigned weights and tested the results to demonstrate how weighting could influence the final score. The team looked at a variety of scenarios that changed the final scores but there were few modifications that resulted in a change in the rankings. They alternatives are listed in rank order of performance from lowest (or best performing) to highest (or worst performing).

Alternative X – Re-Engineering along Generally Current Alignment

Alternative X was developed at the request of the Federal Highway Administration (FHWA). FHWA wanted to make sure that Caltrans had given full consideration to a holistic effort to reengineer a roadway generally along the current alignment to increase long-term stability through large-scale dewatering, walls and other structures, terracing, alignment retreat in specific locations and other improvements. To date, most repairs and improvements made to Last Chance Grade have been in reaction to earth movement. Alternative X had positive performance on most of the criteria and performance metrics. For example, Alternative X has by far the lowest construction cost and the smallest project footprint, limiting potential impacts. However, Alternative X performed relatively poorly on the operations metrics, eliciting concerns from some working group participants. Caltrans responded to such concerns by noting its successful implementation of dewatering activities at other locations and intention to further develop and refine this alternative prior to the environmental document.

Alternative F – LCG Tunnel

Alternative F includes approximately one mile of tunnel that runs generally parallel to the existing alignment to greatly reduce potential impacts to natural and cultural resources including old growth trees. Limited geotechnical studies support the feasibility of this alternative. While Alternative F is the second highest cost alternative (scoring poorly), Alternative F has lower resource and construction impacts and performs well on operation metrics. Alternative F's relatively lower environmental impacts also correlate with reduced mitigation costs.

Alternative L – Upslope Realignment

Alternative L is an alignment that would be located upslope of the existing roadway. The intention of Alternative L was to achieve a higher level of stability relative to the existing roadway. Recent geotechnical analysis revealed unanticipated results that the desired level of stability would likely not be achieved. The poor performance on the related metrics, along with the substantial impacts created by cutting a new path through current park land, resulted in a higher than expected score on this alternative and potential for it to be removed from consideration. While no formal decision was made, there were no voiced objections to removing Alternative L from further study.

Alternatives A – East Side Realignment (A1 Short Tunnel, A2 Long Bridge)

A1 and A2 go to the east of the ridge above Last Chance Landslides. A1 includes a short section of tunnel to rejoin US 101 on the north and A2 includes a long bridge to rejoin US 101 on the north. Both have significant cuts and fills creating a very large footprint that would require significant soil disposal and other construction impacts, which strongly impact environmental resources. While A1 performs well on operations, A1 is mostly located in current park land resulting in poor scores in related metrics. There were no voiced objections to removing the A alternatives from further study.

Alternatives G – West Side Realignment (G1 Short Tunnel, G2 Long Bridge)

Alternatives G1 and G2 are just east of the ridge above the Last Chance Grade Landslides in Redwood National Park and Del Norte Coast Redwood State Park. These were the two lowest performing alternatives across all metrics. Like alternatives A1 and A2, these have a large project footprint and thus substantial construction impacts. GI and G2 were consistently scored medium and high in the metrics; the alternatives did not receive a "green" rating on any of the

performance metrics. There were no objections voiced in response to a suggestion to drop the two alternatives from further consideration.

B. Overall Assessment Process

A summary of stakeholders' comments from across the four workshops is provided below. The project team will consider all comments received in preparation for the final workshop.

Participants were largely satisfied with the detail included in the analysis and expressed confidence or satisfaction with the analysis process. Some expressed their appreciation for the rigor used in the process and how clearly it was explained during the workshop. Some found the maps and charts very useful, adding considerably to their understanding of the impacts and footprints of each alternative and their ability to provide useful feedback. Some participants were surprised by the initial results, but the explanation and additional information led to a change of opinion regarding the perceived impacts of particular alternatives.

- There were requests for more detailed information, including:
 - A complete summary of the information in the preliminary analysis;
 - Maps that clearly show the position of the most likely alternatives and associated structures, as well as potential new edges;
 - An overall timeline of the project including what studies are ongoing and which are scheduled to begin soon;
 - More specific information regarding natural resources metrics and mitigation (see below); and
 - A copy of the analyses and presentation slides.
- Overall, participants supported reducing the list of alternatives to be studied to increase efficiency, decrease costs and lessen the time needed for analyses. However, they noted the importance of including an analysis of the alternatives eliminated from further study in the environmental document. This will help clarify to the public why they are no longer being studied / considered, as well as satisfying the requirements of some permit evaluation processes.
- Although most felt that the rankings of the alternatives were consistent with their expectations, some were surprised that various alternatives ranked either higher or lower than they expected.
- Comments and questions about the metrical analysis and ranking process included:
 - It is important to note the concerns expressed even when they did not change the score for the metrics or alternatives.
 - Did any of the scoring take engineering feasibility into account?
 - How did climate change resiliency specifically, planning for extreme weather events – figure into these metrics?
- Working Group participants responded positively to a proposal by Caltrans that Workshop 3 should be convened as one large meeting rather than four separate stakeholder group meetings. They also asked that information used in the alternatives analysis process be sent to all working group members.

• Participants expressed their appreciation for Caltrans' ongoing work to identify a long-term solution while keeping the current road open during landslide repairs. Several noted that they find Caltrans very open to stakeholder input and appreciate their willingness to provide project information. They appreciate the dialogue between stakeholders with a variety of perspectives and consider that reducing the alternatives to be studied to a manageable number is a great accomplishment.

C. Comments on Specific Metrics

Operations

• Some participants elevated the importance of operations as a metric, especially given closures due to the recent rock and landslides, emphasizing that the entire purpose of the project is to keep the road open and safe. Although there was agreement that it is crucial to avoid or mitigate impacts to the environment, they questioned whether the risk of road closure should be considered among the core factors and/or weighted more heavily.

Cultural Resources

- Participants expressed some concern that cultural resources were eliminated as a metric because those resources are an important consideration in the selection of an alternative. They were pleased that the project team considers these resources to be a key concern and will present detailed information for discussion at tribal council meetings, as well as performing ethnographic interviews with tribes, in the very near future. Tribal input is paramount in the consideration of impacts to cultural resources.
- Tribal participants explained that natural resources and cultural resources overlap, even though the law defines them separately. Some stakeholders were curious to know whether the value of natural resources metrics would be increased if their cultural value were integrated.
- It was appreciated that traditional cultural properties and gathering areas were mentioned, since resources of significance include more than those discovered through archeological activities. The value of cultural resources cannot be determined by prioritizing them based on the number or location of artifacts or other specific metrics.
- It is an ongoing challenge to share cultural knowledge with young people given the loss of access to resources caused by growing population and other existing impacts. It is therefore crucial to avoid further impacts as much as possible.
- Recommendations for providing information to tribal councils included:
 - Provide a breakdown of details for the natural resource metrics.
 - Visuals such as maps are very helpful; they should include topographic and landscape details to clarify how the alternatives are situated in the landscape.
 - For tribal council presentations only, document the general location of tribal cultural resources on maps.
 - Information should be sent out prior to the council meetings.
 - Operational measures must also be discussed as closures have had a profound impact on tribal government.

Natural Resources

- Concerns and questions expressed regarding impacts to trees included:
 - Knowing approximately how many trees are likely to be removed per alternative will help stakeholders give better feedback on the assessments.
 - Trees should be documented regardless of size as they are still valuable resources—both natural and cultural.
 - People were curious to know whether trees come down during slides, rather than just resulting from construction impacts. The video of trees sliding down the ridge during the current slide was a great illustration that trees are indeed impacted by landslides.
 - Heavy winds often create blow-overs after logging. Has the possibility of blow-overs on the ridgeline or new edges created by construction been considered among the impacts?
- Other natural resources related concerns and questions included:
 - Have the impacts of the alternatives on all animals been considered, studied and documented?
 - Is there any flat land that could be offered as a new state park or other recreational asset, possibly as a source of revenue?

Mitigation

- Stakeholders wanted to know more about Caltrans' plans for mitigation, including methods, locations, and costs. Specific questions included:
 - Were construction costs were weighted similarly to an equivalent amount in mitigation costs?
 - Were the number of acres considered in relation to the cost of mitigation?
 - Is Caltrans considering the acquisition of offsite lands to assist in mitigation, and have those costs been factored into the analysis?

D. Highest Ranking Alternatives

Stakeholders were generally comfortable with the designation of alternatives X and F as the highest ranking, particularly because they seem the least impactful. While many were satisfied with the recommendation to limit further study to these two alternatives, some concern was expressed for limiting further study to only two build alternatives, especially given doubts about Alternative X and whether these two alternatives will be accepted by the public (see below for more details).

Alternative X

- Stakeholders requested a better understanding of Alternative X, including:
 - How distinct is this alternative from the current alignment; what distinguishes it from simply continuing to repair the current road?
 - How long it will take to obtain additional data to assess its feasibility and compare it to the better studied alternatives?
 - How well does it perform in terms of the operations metrics? Will it require closing the roadway during construction?

- If dewatering is potential mitigation for slope instability, should it be part of the ongoing process of road repair already? How does dewatering affect erosion and does it lower the risk of slope instability?
- Do the estimated costs for alternative X include funding for current repairs?
- Some were uncomfortable with the high ranking of Alternative X and that all but one other build alternative may be eliminated from study without knowing whether X is feasible. It may be difficult to get popular support for this option because many people are frustrated with the never-ending repairs on the existing road, and have difficulty believing that Alternative X is different from just continuing to fix the existing road. It is likely that many will object to anything being done on the current alignment.
- Information provided in the workshop makes the distinction clear and clarifies why Alternative X is being considered, but this needs to be carefully explained to stakeholders and the broader public. Recommendations for doing so include:
 - Present X with well-considered messaging. Characterize it as a proactive, holistic, global solution that addresses root causes, and emphasize that it is a new build.
 Focus on the lack of tree impacts and cost savings from discontinuing study of the alternatives with much larger footprints.
 - Present the alternatives that are top performers first and those that perform less well last.
 - Use visuals to convey the message, such as an aerial view with an outline to give a better idea of how it will look that can be played on a loop at the opening of meetings.
 - If people call for bringing the "A" alternatives back online for study, be prepared to clarify how they perform less well as demonstrated by metrics. Demonstrate that they provide no more advantage for the larger cost and impacts.

Alternative F

- Some were surprised by the high ranking of Alternative F, and that its cost and impacts were lower than expected; many expected it to be recommended for elimination from study. Satisfaction was expressed that it ranked high given its comparatively low impacts and good performance on operations metrics.
- Concerns and questions included:
 - Has Alternative F been determined to be viable, given the geotechnical and safety concerns? Curious to know what kept it in consideration.
 - How far underground will the tunnel be in relation to the forested landscape (both surface and roots)?
 - What is the extent of tree impacts at the tunnel portals?
 - Has a bike lane been considered in the tunnel?
- Suggestion that many members of the public are not in favor of this alternative. Public comfort with the alternative may include:
 - Explain that more certainly has been gained about the stability of the tunnel due to completed and ongoing studies; note how it reduces impacts on the surface.

- Consider using music or sound effects in the tunnel to help relieve stress and claustrophobia (e.g., I-5 bridge outside Eugene which plays a melody as you cross).
- Turn the tunnel into an amenity through the addition of art installations or other features.

E. Lower Ranking Alternatives

Alternatives A1 and A2

 Stakeholders were mostly satisfied with the idea of removing these alternatives from further study, given their large footprints, significant construction and natural resource impacts, and overlap with tribal lands.

Alternative L

• Some stakeholders were surprised that L did not rank more highly. They had hoped that its location upslope from the current alignment would provide more geologic stability. They had not understood that L has an entirely new footprint and would have significant natural resource impacts, including a large number of old growth redwoods.

Alternatives G1 and G2

• Stakeholders agreed that eliminating the G alternatives from further study or consideration is logical based on the analysis and prior discussion. They do not seem viable due to their large scale, high impacts, and poor performance in the metrical analysis.

III. General Findings

Participant comments and feedback from the four workshops indicated there was general support for the criteria and performance metrics used and the rigor of the analysis applied to the assessment that identified Alternative X and F as the two highest performing. Given the substantial difference in performance between X and F and the remaining alternatives, participants appeared open to the recommendation to drop the other five alternatives from further study. There was concern voiced related to studying X given the history of the roadway, current slide activity and little information known about its viability. Should X prove not to be viable, the process would have only one build alternative which features a tunnel.

IV. Polling on Level of Support

Before the close of each meeting, participants were asked to identify their level of support for the refined criteria and initial alternatives assessment. The polling was not considered a binding vote but was intended as feedback on the direction provided to the project team.

The level of support for the overall process as described was neutral or greater across all four workshops, except for a single "somewhat unsupportive" response from Congressman Huffman's Stakeholder Working Group. There were no responses of "do not support." The Cultural Resources Working Group had the highest percentage of those who were neutral (43%); in all other groups, the percentage of those who were either highly or somewhat supportive was greater than the percentage of those who were neutral. The highest level of

agreement was among members of the LCG Partners Working Group, with 100% highly supportive.

When asked to comment on responses that were less than supportive, stakeholders replied as follows:

- So much of the discussion, particularly in relation to cultural resources, rests on tribal input rather than on metrical analysis.
- As a relative newcomer to the group, currently just listening and learning.



Alternatives Analysis Methodology – Workshop #2

Cultural Resources Working Group Monday, March 1, 2021 10:00 a.m. – 12:00 p.m.

Biological Resources Working Group Tuesday, March 2, 2021 3:00 p.m. – 5:00 p.m.

> Partner Working Group Wednesday, March 3, 2021 3:00 p.m. – 5:00 p.m.

Huffman Stakeholder Group Thursday, March 4, 2021 3:00 p.m. – 5:00 p.m.

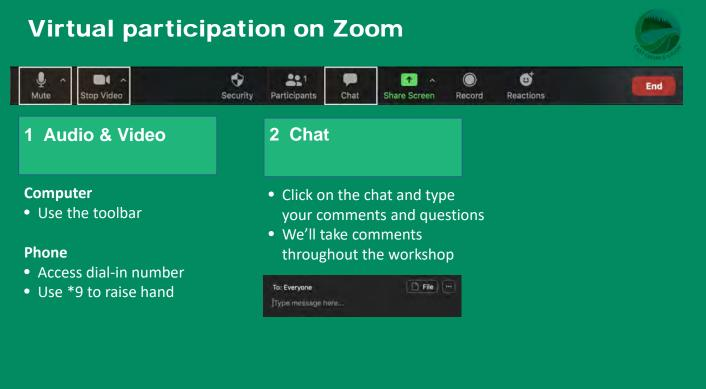
Workshop Objectives:

- Review how the results from Workshop #1 were integrated into the process of the alternatives analysis.
- Get agreement on the process for evaluating the alternatives.
- Get agreement on the results of the assessment and the alternatives to be fully studied.

Торіс	Speaker	Discussion Tool
Welcome and Agenda Review	Jaime Matteoli, Caltrans Joan Chaplick, MIG	Chat and Raise Hands
Highlights of the findings from Alternatives Analysis Workshop #1	Joan Chaplick, MIG	Chat and Raise Hands
Overview of revisions to the criteria and performance metrics	Dina Potter, HNTB John Cook, ICF	Chat and Raise Hands
Presentation and discussion of the initial application of criteria and performance metrics	John Cook, ICF Joan Chaplick, MIG All participants	Chat and Raise Hands
Level of Support for Process to Date	Joan Chaplick, MIG All participants	Polling, Chat and Raise Hands
Next Steps and Closing Comments	Jaime Matteoli	Chat and Raise Hands







Virtual participation on Zoom						S.		
U A CARA		Security	Participants	Chat	Share Screen	O Record	eet Reactions	End
Participants								
 Select icon on the Select 'Raise Hand Participants (2) 			n the par	ticipant	s' window			
 Select icon on the Select 'Raise Hand 			n the par	ticipant	s' window			

Purpose



Purpose of the Alternatives Analysis

• Assess the alternatives and advance those that best meet the project objectives to be further studied in the environmental document

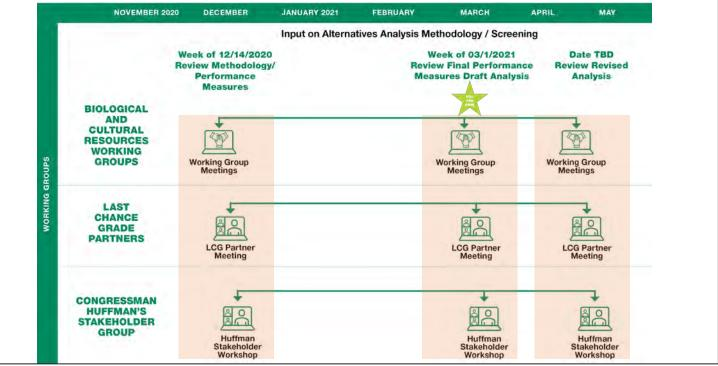
Purpose of Today's Workshop

- Get agreement on how the alternatives are assessed by providing input on the criteria and performance measures and potential weighting
- Review and discuss the results of the assessment
- Explore the best alternatives to carry forward into the environmental document

Value of Screening Alternatives

- Save time and resources reduce footprint to be studied and cost of studies, select final alternative sooner
- Reduces extent of ground-disturbing studies
- Recognize alternatives that don't perform well when assessed based on these metrics
- Design and study resources go further, allowing for more indepth work
- Provides higher level of certainty, lowered risk of schedule delay

Alternatives Analysis Process





Agenda



- Highlights of the Findings from Workshop #1
- Revisions to the Criteria and Performance Metrics
- Discussion of the Results of the Initial Application of the Criteria & Performance Metrics
- Levels of Support for Process to Date
- Next Steps and Closing Comments



Workshop 1

Highlights of Findings

Highlights of Results of Workshop #1


- Assessed five objectives, 11 criteria with 16 performance measures
- Identified the core factors that seemed most important across groups
- Removed criteria and performance metrics related to cultural resources
- Removed litigation as a performance metric; focus of assessment is impacts
- Refined and added metrics related to natural resources

Preliminary Results of Alternatives Assessment

Preliminary Results of Alternatives Assessment



- F and X rise to the top when looking at **all** factors
 - F consistently ranks in top 2
 - X strong except in Operations
- G Alternatives consistently rank low
- A Alts rank strong in Operations but middle of pack for all other factors



Discussion

Polling on Overall Process in Today's Workshop



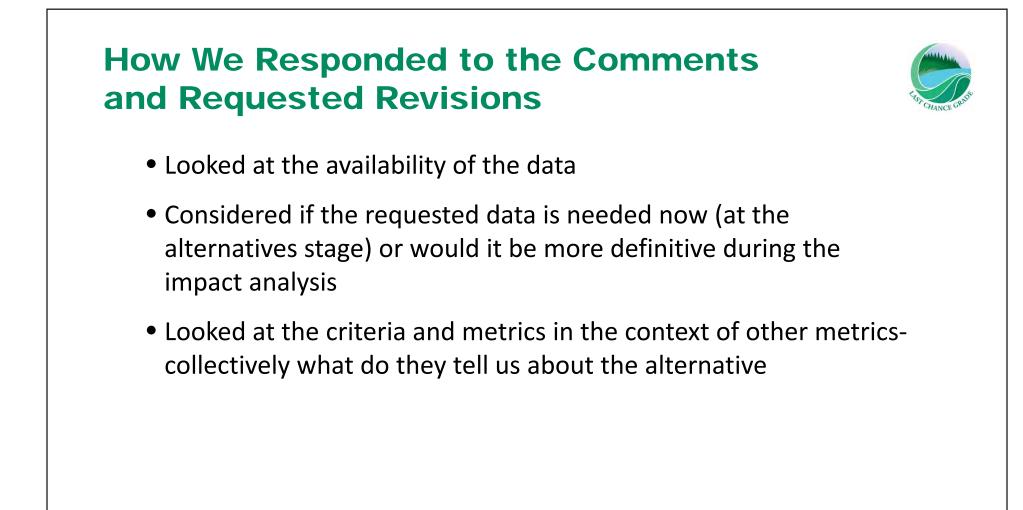
- The poll is anonymous and is not a binding vote. It is intended as a way to gauge general support for the process that has been discussed.
- What is your level of support for the alternatives assessment process as discussed today?
 - Highly supportive
 - Somewhat supportive
 - Neutral
 - Somewhat unsupportive
 - Do not support

Next Steps and Next Meeting



- Meeting format is being replicated with all four groups
- Project Team will collectively review feedback and update the analysis
- Project Team will recommend to the groups the alternatives that will be included in the impact analysis
- Project Team will seek agreement with the groups on the alternatives





Methodology

Working Group feedback informed:

- Refinements/Additions to factors
- Grouping of factors
 - Core Factors
- Weighting of Factors
 - Scoring System
 - Core Factors: weighted most heavily (5 out of 5)
 - Others: Weights assigned by staff, based on Working Group feedback

Cost to construct, millions	х	L	F	A1	A2	G1	G2
Weighted Score	\$220	\$360	\$930	\$1,078	\$690	\$880	\$520
Cost to Construct Score	1	1	5	5	3	5	3

Core Factors

- Trees Areas predominantly:
 - Redwoods
 - Old Growth
 - Mature (Slide Compromised)
 - Green Diamond Marbled Murrelet preserve area
 - Other Mature Conifers
- Cost to build
- Cost to mitigate

Example: Cost to Construct Construction Cost Estimate

- District 1 identified Construction Cost as one of many important ٠ performance measures
- Working Group Round 1 Meetings broad agreement cost is "make or break"
- District 1 elevated cost to a "Core Factor" ٠
- Scoring/Weighting
 - Score
 - Costs for each alternative compared against each other
 - Lowest cost → Lowest (best) score (1 on scale of 1 to 5) • Middle Cost → 3 on scale of 1-5
 - **Highest** cost \rightarrow Highest (worst) score (5 on scale of ٠ 1 to 5)
 - Weight
 - "Core Factors" have heaviest possible weight (5 on scale of 1 to 5) •
 - Weighted Score = Score X Weight
 - Best Possible = 5
 - Worst Possible = 25

nt		\$1,200		Constru		USI LSI	innate			
"make or						•				
		\$1,000			•				ighest Cos	t
	(0)	\$800						•		
	ŞMILLIONS	\$600					•			
other scale of 1	ŞM	\$400		•					•	
scale of		\$200	•					Lea	st Cost	
of 1 to 5)		\$-	X	L	F	A1	A2	G1	G2	
					A	LTERNATI	VE			Factor We 5
			Х	L	F		A1	A2	G1	G2
Cost to construct	t, million	s	\$220	\$360	\$930) \$1	L,078	\$690	\$880	\$520
Score			1	1	5		5	3	5	3
Weighted Score			5	5	25		25	15	25	15

<u>CORE FACTORS</u>	х	L	F	A1	A2	G1	G2	Factor Weight	Equalized Factor Weight
Trees (Sum of all Redwoods (incl GDRC MAMU	13.9	72.5	1.6	2.3	4.7	4.9	7.2	5	3
Preserve) + Other Mature Conifers - acres)									
Weight	3	5	1	1	3	3	3		
Tree Score (Weight Score X Factor Weight)	15	25	5	5	15	15	15		
Cost to construct, millions	\$220	\$360	\$930	\$1,078	\$690	\$880	\$520	5	3
Weighted Score	1	1	5	5	3	5	3		
Cost to Construct Score	5	5	25	25	15	25	15		
Cost of Mitigation	Medium	Very High	Medium	Very High	Very High	Very High	Very High	5	3
Weight	3	5	3	5	5	5	5		
Cost of Mitigation Score	15	25	15	25	25	25	25		
Total Score, Core Factors	35	55	45	55	55	65	55		
Best Possible Core Factors Score									
15									
Worst Possible Core Factors Score									
75	Х	L	F	A1	A2	G1	G2		
Ranking, Just the Core Factors	1	3	2	3	3	7	3		

Green / low number - Best; Red / high number - Worst GDRC = Green Diamond Resource Company MAMU = marbeled murrelet (protected species)

								Factor	Equalized
OPERATIONAL FACTORS	Х	L	F	A1	A2	G1	G2	Weight	Factor Weight
Road Closure Potential	Н	Н	L	L	L	М	М	4	3
Weight	5	5	1	1	1	3	3		
Road Closure Potential Score	20	20	4	4	4	12	12		
Cost to maintain (relative to existing)	Н	Н	L	L	L	М	М	1	3
Weight	5	5	1	1	1	3	3		
Cost to maintain Score	5	5	1	1	1	3	3		
Traffic Mobility	Н	Н	L	L	L	М	М	3	3
Weight	5	5	1	1	1	3	3		
Traffic Mobility Score	15	15	3	3	3	9	9		
	Х	L	F	A1	A2	G1	G2		
Total Score, Operational Factors	40	40	8	8	8	24	24		
Best Possible Operational Score									
8									
Worst Possible Operational Score									
40	Х	L	F	A1	A2	G1	G2		
Ranking, Just Operational Factors	6	6	1	1	1	4	4		

Green / low number - Best; Red / high number - Worst

CONSTRUCTION FACTORS	x	L	F	A1	A2	G1	G2	Factor Weight	Equalized Factor Weight
Footprint Size (acres)	35.7	 167.5	15.4	359.9	371.6	348.7	359.5	4	3
Weight	1	3	1	5	5	5	5		
Footprint Size Score	4	12	4	20	20	20	20		
Time to Construct (years)	3.5	3.5	7	5	3	5	3	3	3
Weight	3	3	3	3	3	3	3		
Time to Construct score	9	9	9	9	9	9	9		
CY of cut/fill deposited within project area	0	0	0	6.8M	7.1M	5.6M	5.9M	4	3
Weight	1	1	1	5	5	5	5		
CY cut/fill deposited on site score	4	4	4	20	20	20	20		
CY of cut/fill to be <i>deposited offsite</i>	400K	2.4M	650K	0	0	0	0	4	3
Weight	3	5	3	1	1	1	1		
CY cut/fill deposited off site score	12	20	12	4	4	4	4		
Trail Relocation Potential (number of trail intersections)	3	7	2	4	2	3	3	2	3
Weight	3	5	1	3	1	3	3		
Trail Relocation Score	6	10	2	6	2	6	6		
Total Score, Construction Factors	35	55	31	59	55	59	59		
Best Possible Construction Score									
17									
Worst Possible Construction Score									
85	Х	L	F	A1	A2	G1	G2		
Ranking, Just Construction Factors	2	3	1	5	3	5	5		

Green / low number - Best; Red / high number - Worst CY = Cubic yards

Alternatives Ranking Matrix, Page 4

NATURAL FACTORS	х	L	F	A1	A2	G1	G2	Factor Weight	Equalized Factor Weight
Other Vegetation-Related Natural Factors (Exclude	s Redwood	s and Matu	re Conifers - s	ee Core Issu	ies)				
Red Alder (Parks + GDRC)	12.3	61.1	8.0	69.4	69.4	102.9	103.2	3	3
Weight	1	3	1	3	3	5	5		
Red Alder Score	3	9	3	9	9	15	15		
Coastal Scrub/Grassland (Parks + GDRC)	2.5	19.7	0.5	6.0	6.0	23.2	23.4	3	3
Weight	1	5	1	1	1	5	5		
Coast Scrub/Grassland	3	15	3	3	3	15	15		
New Edges - Natl + State Parks (miles)	1.4	2.7	1.7	0.8	0.5	2.2	1.9	3	3
Weight	1	5	3	1	1	3	3		
New Edges - Natl + State Parks	3	15	9	3	3	9	9		
New Edges - GDRC	0.0	0.0	0.0	2.2	2.5	1.0	1.3	1	3
Weight	1	1	1	5	5	3	3		
New Edges - GDRC	1	1	1	5	5	3	3		
Other Green Diamond Land (e.g., logged 2000-									
2010, logged 2010-2020, other conifer young, and									
young redwood)	0	0	0	273.3	282.9	192	200.2	2	3
Weight	1	1	1	5	5	5	5		
Other Green Diamond Land Score	2	2	2	10	10	10	10		
	х	L	F	A1	A2	G1	G2		
Combined Score, Other Vegetation-Related									
Natural Factors	12	42	18	30	30	52	52		
Best Possible Other Vegetation Score									
12									
Worst Possible Other Vegetation Score									
60									
Vegetation Factors - Ranking	1	5	2	3	3	6	6		

Key:

Green / low number - Best; Red / high number - Worst GDRC = Green Diamond Resource Company

Caltrans District 1

Last Chance Grade Alternatives Assessment Workshop #2, March 2021—Summary of Results Appendix B: Alternatives Analysis Process - Additional Information

Alternatives Ranking Matrix, Page 5

NATURAL FACTORS (continued)	x	L	F	A1	A2	G1	G2	Factor Weight	Equalized Factor Weight
Wildlife-Related Natural Factors									
MAMU <i>occupied</i> habitat	0.0	0.0	0.0	0.4	0.4	0.4	0.4	4	3
Weight	1	1	1	1	1	1	1		
MAMU occupied habitat score	4	4	4	4	4	4	4		
MAMU <i>designated critical habitat</i> (acres)	57.2	137.7	13.7	7.60	10.0	54.8	57.1	2	3
Weight	3	5	1	1	1	3	3		
MAMU critical habitat score	6	10	2	2	2	6	6		
Marten Core habitat (acres)	17.2	36.6	2.4	44.70	56.9	46.1	56.2	3	3
Weight	3	3	1	3	3	3	3		
Marten core habitat score	9	9	3	9	9	9	9		
Potential to Disrupt Wildlife Connectivity (Rating)	Low (1.5)	Low (2)	Low (1.0)	High (4.5)	High (5)	High (3.5)	High (4)	3	3
Weight	1	1	1	5	5	5	5		
Wildlife Connectivity Score	3	3	3	15	15	15	15		
NSO suitable habitat (acres)	14.0	72.5	3.9	146.6	152.5	72.6	79.2	4	3
Weight	1	3	1	5	5	3	3		
NSO suitable habitat score	4	12	4	20	20	12	12		
Combined Score, Wildlife-Related Natural Factors	x	L	F	A1	A2	G1	G2		
Best Possible Wildlife Score	26	38	16	50	50	46	46		
16.0									
Worst Possible Wildlife Score									
80									
Ranking: Wildlife Factors	2	3	1	6	6	4	4		

Key:

Green / low number - Best; Red / high number - Worst

MAMU = marbeled murrelet (protected species)

NSO = northern spotted owl (protected species)

Caltrans District 1

Last Chance Grade Alternatives Assessment Workshop #2, March 2021—Summary of Results Appendix B: Alternatives Analysis Process - Additional Information

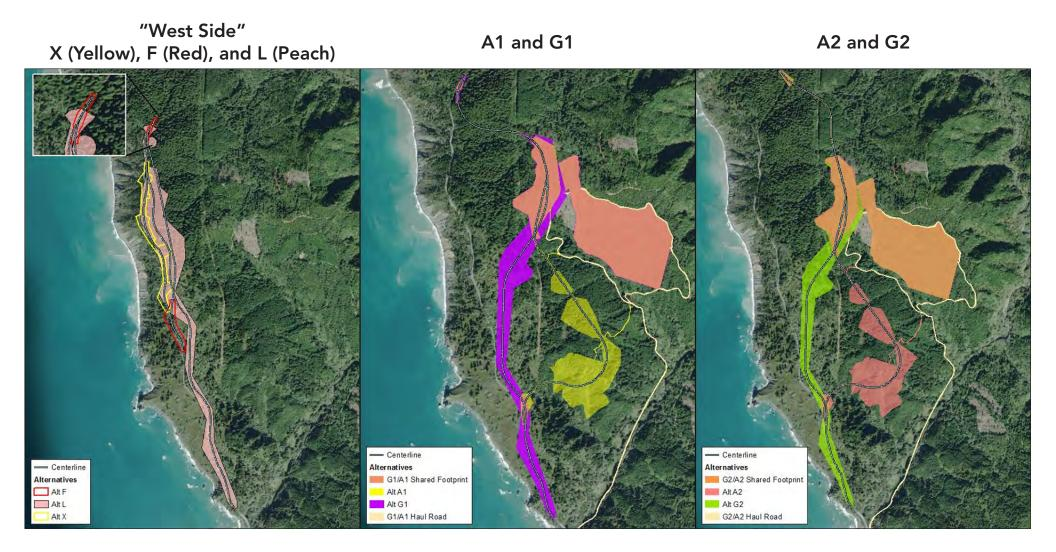
NATURAL FACTORS (continued)	х	L	F	A1	Α2	G1	G2	Factor Weight	Equalized Factor Weight
Waters-Related Factors	~		•	7.12					ructor treight
New Tributary Crossings	0	1	0	7	8	5	7	3	3
Weight	1	1	1	3	3	3	3		
New Tributary Crossings Score	3	3	3	9	9	9	9		
Wilson Creek Watershed disturbance (acres)	1	66.2	4.5	159	177.6	83.6	91.2	1	3
Weight	1	3	1	5	5	3	3		
Wilson Creek watershed disturbance score	1	3	1	5	5	3	3		
	X	L	F	A1	A2	G1	G2		
Combined Natural Factors (Vegetation + Wildlife +									
Waters)	42	86	38	94	94	110	110		
Best Possible Natural Factors Score									
32									
Worst Possible Natural Factors Score									
160	Х	L	F	A1	A2	G1	G2		
Ranking: All Natural Factors	2	3	1	4	4	6	6		

Green / low number - Best; Red / high number - Worst

	Х	L	F	A1	A2	G1	G2
ALL FACTORS COMBINED - WEIGHTED	152	236	122	216	212	258	248
Best Possible Score							
7	2						
Worst Possible Score							
36	6 <mark>0</mark> X	L	F	A1	A2	G1	G2
Ranking All Factors Combined, Weighted	2	5	1	4	3	7	6
	Х	L	F	A1	A2	G1	G2
ALL FACTORS COMBINED - ALL FACTORS							
WEIGHTED EQUALLY (3)	147	225	105	207	201	243	237
Best Possible Score							
7	2						
Worst Possible Score							
36	5 <mark>0</mark> X	L	F	A1	A2	G1	G2
Ranking: All Factors Equal Weight	2	5	1	4	3	7	6
Core Factors + Natural Factors	77	141	83	149	149	175	165
Best Possible Score							
47	.0						
Worst Possible Score							
23	5						
Ranking: Just Core Factors + Natural Factors	1	3	2	4	4	7	6

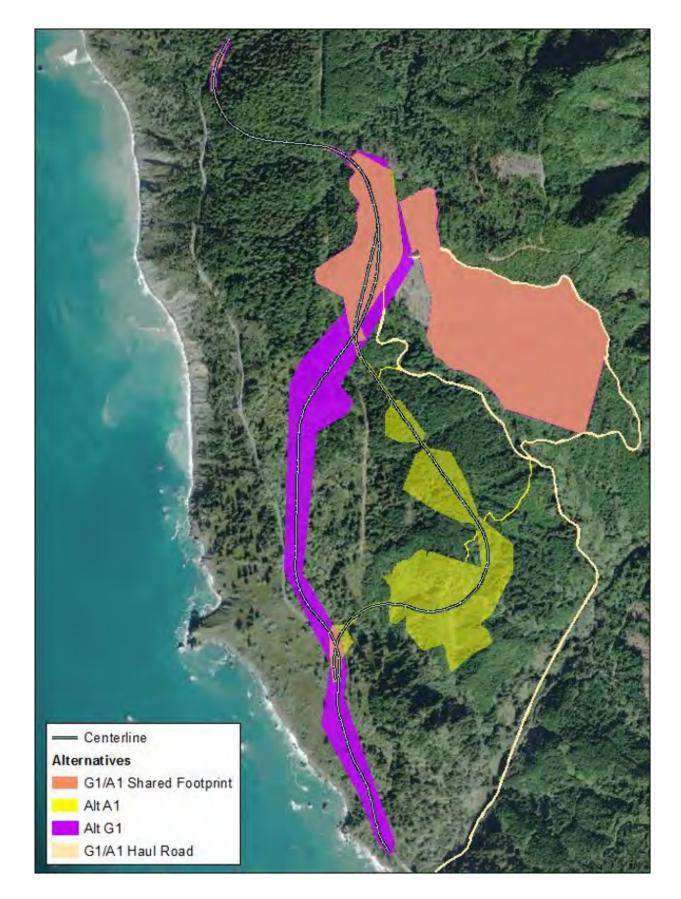
Green / low number - Best; Red / high number - Worst

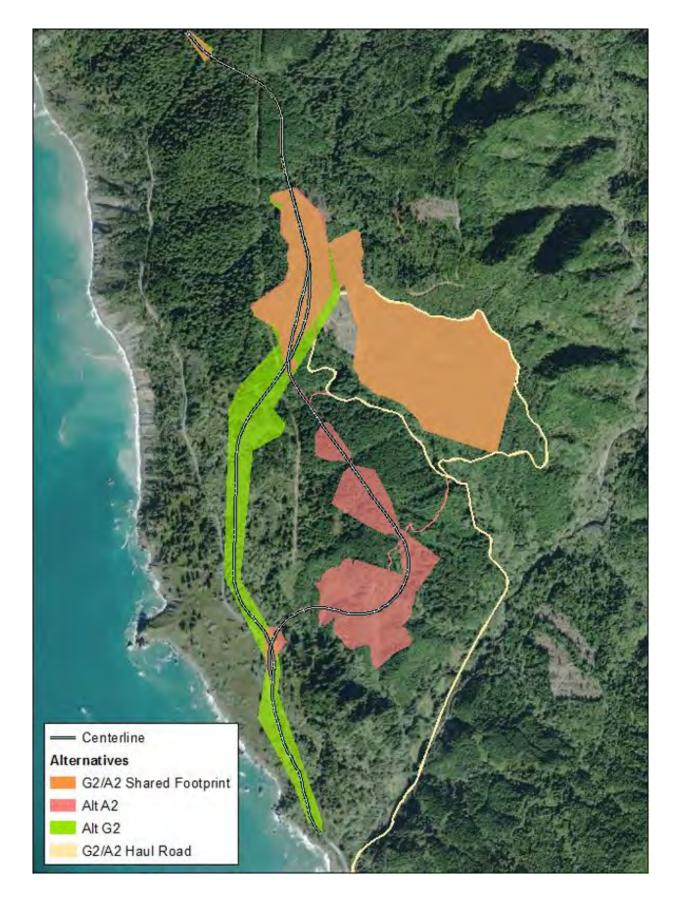
Alternatives Maps: Proposed Alignments Overview



"West Side" X (Yellow), F (Red), and L (Peach)







Appendix C: Workshop Attendance, Polling and Whiteboard Results

Alternatives Analysis Met	anent Restoration Project thodology – Workshop #2 Invitations and Attendance
	es Working Group
Attended	, 10:00 a.m. – 12:00 p.m. Invited, Did Not Attend
	nolders
Stakeh California State Parks • Greg Colins, Cultural Resources Program Manager, North Coast Redwoods District Elk Valley Rancheria • Dale Miller, Chairman • Crista Stewart, Tribal Historic Preservation Officer (THPO) • Richard Warner, Vice-Chairman, Transportation National Park Service / Redwood National & State Parks • Karin Grantham, Chief, Resource Management and Science • Kevin McCardle, Historical Landscape Architect • Saylor Moss, Chief of Planning and Compliance Resighini Rancheria • Kathy Dowd, THPO, Councilperson • Megan Van Pelt, Executive Director Tolowa Dee-ni' Nation • Leann Babcock, Chair • Amanda O'Connell, Tribal Historic Preservation	California State Parks • Amber Barton, Associate State Archaeologist Elk Valley Rancheria • Kevin Mealue, Cultural Resource Specialist (Att. 3/3) Resighini Rancheria • Shaunna McCovey, Director of Natural Resources & Governmental Affairs Tolowa Dee-ni' Nation • Karin Levy, Cultural Resource Specialist • Marvin Richards, Senior Tribal Council Tolowa Nation • Max Keyes, Chairman • Raja Storr Yurok Tribe • Don Barnes, Director, Office of Self-Governance • Rosie Clayburn, Tribal Historic Preservation Officer (THPO) • Grant Klopmeyer, Transportation Planner • Brandi Natt, Transportation (no longer works for Yurok Tribe)
Officer (THPO) <u>Tolowa Nation</u> • Charlene Storr, North Coast Director	Samantha Reid, Cultural Resource Specialist
Projec	t Staff
 Caltrans District 1 Staff Steven Croteau, Senior Environmental Planner, North Region Environmental Tim Keefe, Senior Environmental Planner Alexis Kelso, Project Planning Liaison Jaime Matteoli, Last Chance Grade Project Manager Whitney Petrey, District 1 Native American Coordinator, North Region Stacey Zolnoski, Associate Environmental Planner / Archaeologist Project Team (Consultants) HNTB Dina Potter, Project Manager John Litzinger, Group Director / Senior Project Manager ICF John Cook, Environmental Planning Principal MIG Joan Chaplick, Public Engagement Manager Maria Mayer, Senior Project Associate 	 <u>Caltrans District 1 Staff</u> Sara Atchley-Thomas, District Native American Liaison Alexandra Thiel, Environmental Planning, Biologist (Att. 3/2) <u>Project Team (Consultants)</u> <u>ICF</u> Karin Lilienbecker, Environmental Manager <u>Area West Environmental</u> Aimee Dour-Smith (Att. 3/2)

	es Working Group 021, 3:00 – 5:00 p.m.
Attended	Invited, Did Not Attend
Stakeh	olders
<i>Tuesday, March 2, 20</i> Attended	D21, 3:00 – 5:00 p.m. Invited, Did Not Attend Olders California Coastal Comission Tami Grove, Transportation Program Manager California Department of Fish and Wildlife Jennifer Olson, Senior Environmental Scientist, Coastal Conservation Planning California State Parks Victor Bjelajac, District Superintendent II (Att. 3/3 & 3/4) Shannon Dempsey, North Coast Redwoods District Amber Transou, Environmental Scientist - North Coast Redwoods District Brett Silver, District Superintendent I County of Del Norte Taylor Carsley, Planner Elk Valley Rancheria Orista Stewart, THPO (Att. 3/1) Kevin Mealue, Cultural Resource Specialist (Att. 3/3) National Oceanic and Atmospheric Administration • Dan Free, Fisheries Biologist • Jeffrey Jahn, Branch Chief, West Coast Regional Office • Mike Kelly, Fisheries Biologist National Park Service • David Best, GIS Coordinator, Redwood National Park National Park Service / Redwood National and State Parks • Dave Roemer, Deputy Superin
	 Dave Hillemeier, Director, Fisheries Department Joseph James, Chairman Louisa McCovey, Environmental Director Matthew Hanington, Water Division Manager Richard Nelson, Director, Watershed Restoration Rosie Clayburn, THPO Suzanne Fluharty, Division Manager, Community and Ecosystems

	rking Group 2021, 3:00 – 5:00 p.m.
Attended	Invited. Did Not Attend
Stakeh	olders
California State Parks Victor Bejlaiac, District Superintendent II 	California State Parks Brett Silver, District Superintendent I
 Elk Valley Rancheria Kevin Mealue, Cultural Resource Specialist National Park Service / Redwood National and State Parks Steve Mietz, Superintendent, Redwood National and State Parks Dave Roemer, Deputy Superintendent Tolowa Dee-Ni' Nation Zack Chapman, TERO Director 	 Elk Valley Rancheria Crista Stewart, THPO (Att. 3/1) Richard Warner, Vice-Chairman, Transportation (Att. 3/1) Green Diamond Resource Company Craig Compton, North Coast Director Resighini Rancheria Kathy Dowd, THPO, Councilperson (Att. 3/1) Moonchay Dowd, Vice-Chairperson, General Assistance Program (GAP) Manager Megan Van Pelt, Executive Director (Att. 3/1 & 3/4) Tolowa Dee-ni' Nation Tim Hoone, Transportation Planning Director Amanda O'Connell, Tribal Historic Preservation Officer (THPO) (Att. 3/1) Yurok Tribe Rosie Clayburn, Tribal Historic Preservation Officer (THPO) Joseph James, Chairman Brandi Natt, Transportation (no longer employed by Tribe)
Projec	t Staff
 Caltrans District 1 Staff Steven Croteau, Senior Environmental Planner, North Region Environmental Alexis Kelso, Project Planning Liaison Jaime Matteoli, Last Chance Grade Project Manager Project Team (Consultants) HNTB Dina Potter, Project Manager John Litzinger, Group Director / Senior Project Manager ICF John Cook, Environmental Planning Principal MIG Joan Chaplick, Public Engagement Manager Maria Mayer, Senior Project Associate 	 Caltrans District 1 Staff Sara Atchley-Thomas, District Native American Liaison Tim Keefe, Senior Environmental Planner (Att. 3/1) Rebecca Law, Project Management Support Project Team (Consultants) ICF Karin Lilienbecker, Environmental Manager Area West Environmental Aimee Dour-Smith (Att. 3/2)

Page 4

Huffman Stakeholder Group Thursday, March 4, 2021, 3:00 – 5:00 p.m.						
Attended	Invited, Did Not Attend					
Stakeł	nolders					
Stakef California State Parks • Victor Bjelajac, District Superintendent II Community Representative • Kurt Stremberg Crescent City • Jason Greenough, Mayor Crescent City-Del Norte Chamber of Commerce • Cindy Vosburg, Executive Director Del Norte County Board of Supervisors • Valerie Starkey, Supervisor, 2nd District Del Norte Local Transportation Commission • Gerry Hemmingsen, Commissioner; Del Norte County Board of Supervisors, District 4 EPIC • Tom Wheeler, Executive Director Friends of Del Norte • Don Gillespie Green Diamond Resource Company • Craig Compton, North Coast Director	C. Renner Petroleum • Sabina Renner, CEO / Secretary California Highway Patrol • Lieutenant Larry Depee, Commander California State Parks • Brett Silver, District Superintendent I Elk Valley Rancheria • Richard Warner, Vice-Chairman, Transportation (Att. 3/1) Rumiano Cheese • Gary Smits Save the Redwoods League • Laura Lalemand, Forest Ecologist Yurok Tribe • Joseph James, Chairman					
 Humboldt County Association of Governments Gordon Johnson, Council Member, City of Rio Dell Humboldt County Board of Supervisors Steve Madrone, Supervisor, 5th District Office of Representative Jared Huffman Ciara Emery, Field Representative John Driscoll, District Representative Mational Parks Dave Roemer, Deputy Superintendent Resighini Rancheria Megan Van Pelt, Executive Director 						

Huffman Stakeholder Group Thursday, March 4, 2021, 3:00 – 5:00 p.m.								
Attended	Invited, Did Not Attend							
Project Staff								
altrans District 1 Staff Steven Croteau, Senior Environmental Planner, North Region Environmental Alexis Kelso, Project Planning Liaison Clayton Malmberg Jaime Matteoli, Last Chance Grade Project Manager Charlie Narwold, Chief of Geotechnical Services Karen Sanders, Transportation Engineer, RE, Emergency LCG Projects Matt Smith, Design oject Team (Consultants) ational Center for Conflict Resolution Joy Keller-Weidman, Senior Program Manager, -Huffman Stakeholder Group Facilitator <u>VTB</u> John Litzinger, Group Director / Senior Project Manager <u>F</u> John Cook, Environmental Planning Principal <u>IG</u> Joan Chaplick, Public Engagement Manager Maria Mayer, Senior Project Associate	Caltrans District 1 Staff • Sebastian Cohen, Construction Management Project Team (Consultants) HNTB • Dina Potter, Project Manager (attended all other meetings, had conflict on this date) <i>ICF</i> • Karin Lilienbecker, Environmental Manager Area West Environmental • Aimee Dour-Smith (Att. 3/2)							

Last Chance Grade Working Group Alternatives Analysis Methodology Workshop 2 - Polling Results											
What is your level of support for the alternatives	Highly su	upportive	e Somewhat supportive Neutral		Somewhat unsupportive		Do not support		Total #		
assessment process as discussed today?	%	#	%	#	%	#	%	#	%	#	Total #
Cultural Resources Working Group	43%	3	14%	1	43%	3	0%	0	0%	0	7
Biological Resources Working Group	82%	9	0%	0	18%	2	0%	0	0%	0	11
LCG Partners	100%	4	0%	0	0%	0	0%	0	0%	0	4
Huffman Stakeholder Group	62%	8	31%	4	0%	0	8%	1	0%	0	13

KEY MURAL Whiteboard Notes Cultural Resources Working Group, 3-1-2021 Responses from Responses from Jaime Page 1 Comments Questions Caltrans D1/ Matteoli, Caltrans Project Manager project team Response from Jaime Is X no build or the Matteoli: Developed This will improve Minor changes in Potential to retreat Will analyze data to Need time to develop construction higher after feasibility study; stability without major horizontal position of toward hill, possibly understand if we can concept FHWA requested change in location new retaining walls up the hill? roadway remove water landslide mitigation Response from JM: Waiting concerns Would like cultural Happy to see that F More important to have Happy to present and Show general area, from tribes very Hoping to discuss resources documented and for tribal council consistently ranked conversation about hear concerns at heavily, e.g. Wilson on map to show how cultural resources concerns than use as a tribal councils presentations only high they're being avoided Creek metric Response from D1: I didn't think it was being Cultural resources Previously ranked risk of removed. I thought it was to JM: What would tiered Inappropriate for Haven't assessed Showing general working group will get each location in terms of qualify it as process-based scale show - level of significance - plan was Caltrans to provide many factors with and then use a tiered scale closeness to site and risk more details for own not to show as involvement? values cultural resources to assess Tribal involvement of impacting it assessment numerical value in that process. Okay, because the other Large fill areas may tiered scale assessments Project team D1: Footprint map is JM: re footprint map -Have varying change to structures, are actually based on preliminary; do not yes, will give more amounts of data on responds with quantifiable measures then? making footprint footprint maps have all data detail different areas Am I understanding that smaller right? - however, gathering I agree that assessing the Also, thank you for The natural resources Although the laws risk rather than (Agreement received areas that don't have Natural resources and cultural mentioning traditional "prioritizing" cultural from several are significant don't define them that resources are one in the archaeological deposits cultural properties and same for the Tribes. resources is a better way stakeholders) in them are still highly culturally to the tribes way gathering areas. to be productive in this. significant for the Tribe SOD has entered Del Assessing natural Good map, shows I know for sure that any oak JM: re. "natural and Norte County, Keeping resources should also groves will be a concern of what you're been oak groves healthy is a Parks - no comments mine. If those can somehow cultural resources cover cultural values doing, but more inbe recorded by biological priority as acorns are a being the same" for the purposes of this depth study needed that would be great. staple traditional food. assessment

Caltrans District 1

Last Chance Grade Alternatives Assessment Workshop #2, March 2021—Summary of Results Appendix C: Workshop Attendance, Polling, and Whiteboard Results

MURAL Whiteboard Notes Cultural Resources Working Group, 3-1-2021 Page 2

rom Jaime Caltrans Ianager Broject team

D1: Should natural resources then be given more weight?			Tan oaks mostly in coastal scrub, low density	Can we see vegetation metrics on a map?	Project team: Yes, map can be shown; maps showing other metrics are available as well	
This map will be important to have at Tribal Council meeting	Could the map be sent before a meeting with council?	Yes if that vegetation map can be emailed out to our CRWG that would be helpful.	Include the alternatives map that shows topography/elevation and/or "scenery" base map.	So they can clearly see where the alternatives are on the landscape.	In addition to cultural and nature resources, Elk Valley will be interested in discussing operational measures as closures, both temporary and intermittent, have had a profoun impact to government.	
If cultural value of natural resources were integrated, would that increase their value?	ICF: Yes, would increase weight score but it wouldn't change the outcome of ranking for alternatives	Is that true for all the natural resources and not just Redwood? i.e. animals and other plan species?	demonstration	Changes resultant score of alts but not their ranking; X and F still top 2	The area of impact is much less for X & F than for A; much smaller footprint	
In the near future, preferably before Council meeting, can you email out the breakdown of the natural resources metric.	Important to note concerns expressed even though they don't change score	D1: Yes, that data is included in the overall table tracking all metrics	Will be included in overall report	List of specific vegetation concerns passed on to Caltrans biologist and ICF	ondandored shorles	Can't capture every single plant but areas of high density will be documented
Would still like to see, for instance, oak groves recorded regardless of size	Plan on not mapping trees below a certain size	aiven time / funding	hanks, also helps us give feedback on these assessments			

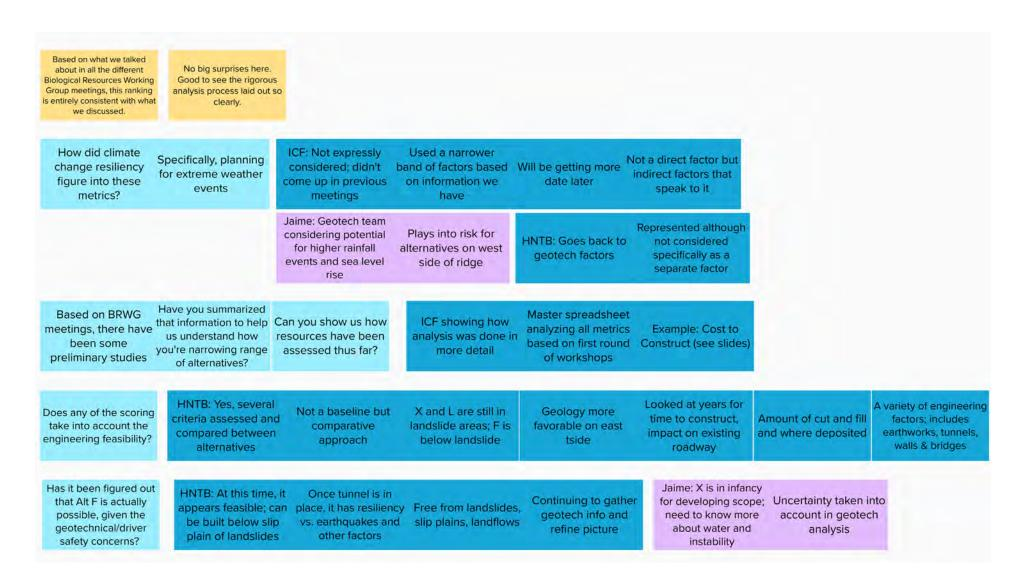
Caltrans District 1 Last Chance Grade Alternatives Assessment Workshop #2, March 2021—Summary of Results Appendix C: Workshop Attendance, Polling, and Whiteboard Results

MURAL Whiteboa Cultural Resources Page 3			e y Comments	Question	Responses from Jain Matteoli, Caltrans Project Manager	Caltrans D1 /	
Haven't seen much info on fauna located in area	How much has that been studied or documented?	Didn't look at entire spectrum of resources for alts analysis	2 Looked at i predictive: marten, mu	owl, anir	survey for all nals later in process		
JM response: Have connectivity measure: new edge, stream crossings, etc.	Alt F would be a one- mile wildlife crossing; this facor included	ICF: There are elk, b picking things easil quantified for this study			When will the ethnographic nterviews with tribes occur?	D1: We hope to begin this spring/summer. We will be setting up another focused meeting soon.	Probably right after we address monitoring for wetland delineation.
Looking at all 7 alts - pleased w/those ranking highest, seem least impact		Makes it difficult to hare knowledge with young people if not easy access to resources	Resources imp by growin population,	ng coun	igh in further at Icil meetings		
JM: ideally council mtgs near the end of March - early April	Will bring more info re. resources to those meetings	D1: Need to set up various meetings - wetland designations, ethnographic interviews	Prioritizing council mee sooner than	etings vviii na	ave biologists present		
I would also suggest making sure to have overall timeline of the project - what studies are currently going on and which are coming up soon.		Need to communic what's happening each working grou to all	in				
Need communication at tribal level and info from all	Ethnographic meetings need to happen soon; please prioritize	JM: considering o large meeting for f workshop			thers agree	Facilitator: Any feedback from those who are "neutral" in support of process discussed today?	NPS is neutral because a lot of this discussion weights on Tribe input.

Caltrans District 1

Last Chance Grade Alternatives Assessment Workshop #2, March 2021—Summary of Results Appendix C: Workshop Attendance, Polling, and Whiteboard Results

KEY			
Comments	Questions	Responses from Jaime Matteoli, Caltrans Project Manager	Responses from Caltrans D1 / project team



KEY			
Comments	Questions	Responses from Jaime Matteoli, Caltrans Project Manager	Responses from Caltrans D1 / project team

Are \$1M of construction costs weighted similarly to \$1M of mitigation?	ICF: Construction and mitigation costs given highest weight	based on engineering	Not dollar for dollar; weighted evenly	Jaime: ROW included in cost of mitigation. Didn't separate by higher or lower	The # of acres is related to that as well?	Jaime: Yes, and location
ICF summarizing how natural resources factors affected the analysis	Can we get a copy of these analyses?	Would like a closer look at fragmentation / new edge	Is that mapped out somewhere?	Some edges might be more dangerous / fragmented than others	Jaime: Will provide these analyses once ready	ICF showing series of maps which show edge effects of each alternative
Have you split new edge in parklands vs. Green Diamond?	Yes, maroon color is Green Diamond land	Park land weighted higher than Green Diamond (known to be diminished natural resources)	Those maps are great This is the first time I'v seen a "true" footprint f each route/alternative Really informative.	e or		
How far below the surfact is the tunnel in Alt F in relation to forested landscape on surface / roots?	HNTB: assuming a 20 ft. depth as a no- disturb zone	Bored tunnel at least 60 ft. below ground	Under higher land, several 100 ft. underground	Footprint impact area higher at the ends		

KEY			
Comments	Questions	Responses from Jaime Matteoli, Caltrans Project Manager	Responses from Caltrans D1 / project team

MIG: Comfort level with removing G alternatives from study?	No decisions today - wondering if anything is missing from analysis that would make you uncomfortable in removing them	Getting rid of the G alternatives seems very logical to me based on the analysis and everything we've discussed in the pas	scale analysis so	core the list to be		
Coastal development permit evaluation - will be important to track level of analysis done for all alternatives to track what went into honing list	Will want to understand what went into eliminating alts	desirable; won't just	NUDUC WAY THEY are no	Show why selected alternatives are best		
D1: yes, will be a robust section explaining this in the EIR	Will show evidence why not moving forward	HNTB: A alts mostly drop out because they are long with significant disposal	Gs perform similar to As but have geoflow issues; also in the middle of park	L creating more geotech hazard than X by going into slope	Will also include alts eliminated in earlier rounds	
Approximately how many redwood trees will be removed per alternative?	D1: showing estimated tree removal table	Rough estimates of numbers of trees removed by diameter for each alternative	Took sample data throughout area; extrapolated #s based on acreage	Oldest trees tended to be smaller diameter (due to instability of area)	d Not less valuable, but not what people typically think of as old growth	Those areas mostly in Alternative L - further up on slope compared to other alts
For the L alternative - highest # of old growth trees to be removed	Yet it scored low on the graph. How do the two relate to each other?	ICF: L scored poorly. X and F scored best.	Great graphs (tree removal chart)	Jaime: Update construction te ongoing repair about 20-30 smal have come d	am on Reminder that t work - risk even with conifers build optic	n no-

KEY			_
Comments	Questions	Responses from Jaime Matteoli, Caltrans Project Manager	Responses from Caltrans D1 / project team

Old growth trees are within portion of park considered to be old growth?	D1: yes, that is considered the community type, not largest trees; includes Doug Firs, etc.	Showing vegetation map; negligible effect on A's and G's, none in X, F, L	Trees in parkland mostly alder and coastal scrub; no old growth or mature site compromised on Green Diamond Land			
How and where is Caltrans looking at mitigation?	Are you considering lands offsite, etc.?	Would be ideal to see planning for advanced mitigation	Jaime: have thought more about process than mitigation at this point	Need more data to discuss mitigation - will be engaged, complex, and require agreement on what will best mitigate	Need to know r about impacts, bring people to keep them at the	then document for work at Red Schoolhouse;
D1: mitigation top of our priority list; will have group meetings, make sure all is considered	Are you thinking about costs in terms of land acquisition?	Remind us how you're considering that	Jaime: thinking in terms of some land acquisition	Best approach is to work with working groups; go with what i already considered a good idea!		
Neutral on poll because I'm just listening and learning at this point	l agree that you coule probably drop the G alternatives	think of having one	big	ea Yes, a big would b		ge group meeting sounds good

MURAL Whiteboard Notes					
Partner Working Group, 3-3-2021					
Page 1					

KEY			
Comments	Questions	Responses from Jaime Matteoli, Caltrans Project Manager	Responses from Caltrans D1 / project team

Please explain why cultural resources were removed as a metric	Jaime: The process of speaking to the tribes is more important than assigning our own value assessment	Need to respect tribes' assessment of resource value	The tribes have all information; we will discuss further and get feedback during meetings with tribal councils	Please review alignment of Alt X	Jaime: Assuming retaining walls entire length - footprint very similiar with minor cuts into the hill	Map doesn't show drainage system; will go toward ocean. Must be developed
Curious why L and X weren't more distinct in analysis.	Specifically with regards to operations.	Hoped that L would offer advantages for being upslope, providing more stable geometry.	Jaime: Geotech team doesn't see a huge increase in stabilty for Alt L	the same landslide;	that can come down,	HNTB: Performance was similar but mpacts greater for L
Will the planned geotech work reveal if you're able to anchor to something more stable?	HNTB: yes, it will. Also, with L, you're blazing a new trail up the slope	Will also create more edges which shows up in the rankings as more impact	Is dewatering needed for both?	After you log, heavy winds will create blow-overs; hav you considered whether there will be blow-overs or new road edges / ridgeline	 Jaime: have not hear a discussion of that; will make a note of it 	
Can we weigh in on additional or eliminating alternatives?	Have we talked to either cultural or natural resource depts. from Yurok or Tolowa Dee-ni' about these impacts?	The footprint for the and G alts overlaps those lands		HNTB: We are proposing that L, A1, A2 and G2 be dropped	That will leave X and F with a tunnel - minor cut and fill, no need to go offroad	

MURAL Whiteboard Notes				
Partner Working Group, 3-3-2021				
Page 2				

KEY			
Comments	Questions	Responses from Jaime Matteoli, Caltrans Project Manager	Responses from Caltrans D1 / project team

Thanks for previewing the final scene! I'll be interested to hear the things we've learned about F that keeps it in the analysis.	I had previously thought that the tunne might land on the dropped alternative side.	el Curious to hear more about that. Had heard that tunnel performed low	well but thought cost was	Cost estimate was lower than tunnel cost for A1	Put it ahead of A1 and G1; cost comparble and mitigation less	
Tunnel entrance and exit clearcut zones - what is the extent of that for each alignment?	ICF: reviewed how costs and impacts were weighted to arrive at these results	Suggest that you label the data points more clearly on the chart in the "Cost to Construct" slide	How were the tree removal estimates arrived at - through LIDAR?	D1: Mapped sample plots and extropolated	ICF: Plan for a more precise tree census; estimation adequate for assessment	Impressive analysis!
D1: Re slight compromise: identifying areas where trees are in slides	other side or in a	If the slides continue o move, the trees will shift as well	Jaime: Some trees have come down in current slide	The video of slide damage is a great demonstration	Estimated tree removal graph is clear and very helpful	
Again, surprised that L isn't more of a contender	HNTB: It's virgin ground, gain nothing by going farther uphill	L carves through Green Diamond land; A alternatives more in parkland	A alternatives have huge footprint	What about considering impacts on animals?	ICF / D1: showing how natural resource impacts re animals and habitat were considered	

MURAL Whiteboard Notes	KEY					
Partner Working Group, 3-3-2021 Page 3	Comments	Questions	Responses from Jaime Matteoli, Caltrans Project Manager	Responses from Caltrans D1 / project team		

ls there an "ask" today?	D1: It is - are you comfortable with this methodology now that you have seen "under the hood?"	Will come to you w/a recommendation in April w/alts to be eliminated	First want to ensure you're comfortable			
HNTB: How do you feel about F and X going forward?	Makes sense after seeing the analysis; seems solid, good process, I feel satisfied	Happy with eliminating Alternative L	Like the analysis and how well it has been explained	Makes sense to me	Surprises: thought tunnel would be priced out and that L would be closer to X	Comfortable with results
HNTB: with Huffman group, should we show details first?	"Spoiler" at front end makes it easier to understand	This are good metrics; I was also surprised at results	Understand now that L is a new footprint	Would like to see more map detail on most likely alts; hillside	Zoom in on details and structures	
Have you considered emotional reaction that people will have to on-alignment alt?	Probably tunnel vs. current alignment will be polarizing	Many will object to current alignment; tunnel never popular	Think carefully about how to frame these results	Explain that there is more certainty about stability of tunnel due to completed and ongoing studies	Clarify how metrics are being used to make decision	
Film aerial view with outline to give better impression of how timber, mountain, etc. will look	Put it on a loop at the opening of the meeting	Note: drones not usually permitted on m state park land	D1: also have 3D lodeling / topo maps that may help			

MURAL Whiteboard Notes Partner Working Group, 3-3-2021 Page 4		KEY Comments	Quest		Responses from Jaim Matteoli, Caltrans Project Manager	Responses from Caltrans D1 / project team		
Thinking ahead: what happens to balance extra costs with tunnel option?	How does Caltrans make that choice between X and F?	Jaime: good qu Will need to I clear concept fo	nave	conceptua watering	a better model, al design for de- g and maybe a inary design	Will have a much design and sens whether we ha confidence in it c	se of ive	Hopefully can determine within 3 years
If public support, may be able to accept latent risk in an alt that otherwise performs better	F is a big ask when compared with X	Is there any flat could be offer new state park asset for some a profit?	ed as a or other	e con	me: Biggest economic sideration is a reliable road	There are opportunitie recreational a e.g., Devil's Sliv	s for ssets;	Will be considered and discussed
MIG: what else can we do to increase comfort level with a tunnel?	Bridge outside of Eugene on I-5 plays a melody as you cross	Use similar musi sound effects in t to relieve stres claustrophobi	unnel ⁴ ss /	possibilt	ations also a y; turn it into amenity	Note how it red impacts on surf		

MURAL Whiteboa		KEY				
Partner Working (Page 5	šroup, 3-3-2021	Comment		Matteoli, Caltrans	sponses from Caltrans D1 / project team	
Have you considered bike lane in tunnel?	There will be a standard width shoulder in tunnel	Jaime: what do you think people will thin of X?		neverending proce	255	
Is it sliding because we keep digging or just because that's what it does?	Jaime: That's what it does		Curent road is moving because of water and weather	Hope to demonstrate and prove that water is the issue	The question: can we address that root cause?	
Tribes seeking alternative without devastation to the environment	Jaime: haven't yet taken a global proactive approach to addressing landslides	Fixing areas one at a time; have not previously considered proactive mitigation	That's the distinction between current situation and Alt X	Characterize X as proactive, holistic global, addressing root causes	, And emphasize that it	Hard to get people to believe you're not just fixing the existing road
MIG: do you think there will be a call for one more alt because they don't trust X?	Or will analysis clarify?	Depends on how you present it. Use marketing techniques	If you focus on lack o tree impacts, it will g over well			Push the alts that are the top perfomers first, those that perform less well last
Re. people wanting to bring A alts back online; be prepared to clarify how they perform less well as demonstrated by metrics	Demonstrate that they provide no more advantage for the larger costs and impacts					

MURAL Whiteboard Notes Huffman Stakeholder Group, 3-4-2021 Page 1		KEY					
		Comments	Que	IESTIONS Responses from Matteoli, Calt Project Mana		rans Caltrans D1 /	
Thanks, Caltrans, for the work on keeping the road open during the current slides	I want to just express how impressed I am by all of the good work that Caltrans has put into this project. Nice job y'all!	Have the construct costs for Alt F bee revised? They we previously very hig	It F been hey were		till among est cost natives	Construction cost, along with mitigation cost and old growth impacts, weighted most heavily	However, F is lower impact / smaller footprint than most others so it still comes out on top
The alignment for L has changed. Surprised by the # of old growth redwoods.	ICF: showing maps comparing the footprint of alternatives	F has a smaller footprint than severa other alts	al fo	L will require a large footprint with lots of tree removal, cut & fill			
					-	However, during	

iowever, durinc Can moving higher D1 Geotech: the idea Also get closer to studies found a lot of There is relief in terms headscarp and upslope improve was to retreat from large diameter of drainage geotech stability? stabilize redwoods on the slope coastal erosion - more than expected

MURAL Whiteboard Notes Huffman Stakeholder Group, 3-4-2021 Page 2

KEY			
Comments	Questions	Responses from Jaime Matteoli, Caltrans Project Manager	Responses from Caltrans D1 / project team

How much would it take in time to find out how X would rank given the research needed to compare?	Jaime: will take a couple years.	Will study geotech, ground water and movement	Will have an answer after publication of EIR but prior to choosing final alternative	D1 Geotech: Environmental and Engineering progressing at the same time
So it will be carried forward along with other alts to be studied to provide more time to study?	Yes, and we'll continue to study until we know whether or not it's feasible	If it proves unfeasible, we'll drop it from consideration	Based on suggestion from FHWA to consider global mitigation approach	
Does X require closing roadway during construction?	Jaime: we'd keep the road open but there would be traffic impacts	Down to one lane at times during construction		

MURAL Whiteboard Notes	KEY			
Huffman Stakeholder Group, 3-4-2021 Page 3	Comments	Questions	Responses from Jaime Matteoli, Caltrans Project Manager	Responses from Caltrans D1 / project team

If X involves dealing with waterflow on that bank - wouldn't that be part of ongoing process now to salvage road bank we have?	water and steer it	If chosen, will you start spending money on mitigating water problems?	Why is this not happening already?			
Jaime: good question! Have never been able to do this.	Have not had global, holistic program to study the groundwater	Had to drop rigs in state parks	Have never understood the groundwater	Took 3 years to get the borings in place; now able to study	Can't just drill a hole and try it; will be a very specific, dynamic design	Will take much design, consideration and analysis
D1 Geotech: lowering the groundwater surface elevation within the landslide	Large dewatering system on I-80: entails large diameter shaft	Thousands of feet of horizontal drains - runs on a series of pumps	Once constructed & turned on; no longer any water in landslide.	If proves to be feasible, will be done.	Like pulling a drain while it's draining	
Doesn't removing the groundwater effect the erosion of the toe?	Jaime: part of overall mitigation strategy	Studying whether toe erosion is part of the problem	May be part of Alt X, will generate environmental issues; needs to be studied	Geotech: dewatering only effective if we car mitigate landslide depredation	Must partially retreat as well as mitigate erosion	
Jaime: move road inland and also retaining walls along entire length of landslide	Doing everything we can to mitigate, will be millions of \$ of mitigation	I would like to get an electronic copy of all these excellent slides of analysis of options. Tha for all the great work	of the nks			

MURAL Whiteboa		24	KEY							
Huffman Stakehol Page 4	der Group, 3-4-20	21	Comm	nents	Question	ns F	esponses from Jaime Matteoli, Caltrans Project Manager	Responses from Caltrans D1 / project team	n	
Can you go back to the "Operations" consideration please?	When discussing operations and closures - seems the whole point of project is to deter that	If picking a pro spend million and still hav closures, what	is of dollars ve 3-week	for natura trying to r and op	nd need to care al resources, but make road safer pen for a long iod of time		ding metrics rustrating	Low marks metrics equa safety risk	te to	
Jaime: same concerns on our mind.	If X is not a safe, reliable roadway, we won't build it, but there is potential it can be.	at the don't thin	d that it's st top - many k it's a viab ption	Unde	erstand it's the a control group					
Geotech / ICF: looked at "what if" scenarios	F and X keep coming out on top even if tripling weight of core factors	Same if tro weighted heav	more	factors e	reighting all equally, they e out on top	chang	would need to e to disrupt that ominance?	If operations an weighted twice as as all other factor would drop to fou after A1 and A2	high s, X urth	
What is most disturbing?	Elminating options without knowing if X is feasible	such a la that it v	udying A alts arge footprin would have ce impacts	in du	ddition to more st and time for studies	9 O	ant to spend \$10 n analyzing what seem to be more likely solutions	some mone	ey on	If we had all money in the world, would study all of them
Transportation dollars are limited	Take the decision very seriously, won't propose anything that won't keep people safe									

URAL Whiteboard N		KEY						
uffman Stakeholder (age 5	Group, 3-4-2021	Comments	QL	uestions	Responses from Matteoli, Call Project Mana	rans	Responses from Caltrans D1 / project team	
So are you advocating a tunnel or the existing roadway?	As a newer member to this group I remember my shock when I discovered that ALL THE OPTIONS came with great disadvantages.	And I remember Jaime looking at me and nodding, that yes, the choices were not good t were the best we had	out	scenari elimina	ke "what if" ios would ate the G tions			
Are you suggesting road closure be a "core" item then? Or weight it more, perhaps?	ICF: was in the operations grouping with weight of 4	Showed X and L doing very poorly		If included factors and more heav add a few total s	l weighted ily - would points to	core	nply moving it to e factors wouldn't change results	Giving it a much higher weight would change results
When looking at current alignment - X would be a significant change	If you could dewater and tore up the toe, would it lower the risk?	Jaime: likely, but possible it remains high risk and then we'd weigh heavily	5	fundin	this include g for currer epairs?		Jaime: No, that emergency fundi that is complete separate	ng
Agree with Jaime re cost / probability of litigation with many alts	We're probably looking at a long tunnel and needing to get a billion in funding	Can eliminate a lo	ot of	F				

MURAL Whiteboard Note Huffman Stakeholder Gro Page 6		KEY Comments	Questions	Responses from Jaime Matteoli, Caltrans	Responses fro	
-		Comments	Questions	Project Manager	project tean	
Is X a relatively new suggestion? Or has this been an option all along?	It has been an opt for a number of ye L is a newer optic	ars. Gs. Do	esting point re to study As and we have data t le if F is viable?	o data, ne	ave early ed more vestigation	In design and possibly in current phase
Trying to grasp X; understand why it's being considered	Is X not an alternative route? Is it subject to this process? Can it b evaluated differently	FHWA	on raised by A; have you red mitigation rnatives?	Would need fundin		Introduced to this group in 2018 and group agreed
For NEPA/CEQA purposes, X is a new alternative and not the "no build" alternative.	X would effectively be "new build" of the roa relatively (but not who within the current alignment. Right?	d,	Yes	It is a build current hig build, all a sustai	hway is no- agree not	ICF: No build is required to be on the table
G options do not look like viable options	If we eliminate "bypass" alts, do that speed up E process?	es that c	if we can do, an probably EIR one year early	Will help ke schedule, a tunnel will ta 7 years ta	although ake about	

MURAL Whiteboa			KEY				
Huffman Stakeho Page 7	lder Group, 3-4-2		Comments	Questions	Responses from Jaime Matteoli, Caltrans Project Manager	Responses from Caltrans D1 / project team	
Was surprised that cost and impacts of F were not greater	Also surprised that L didn't score higher	Walking throug analysis makes clear that X and perform bette	d F	or focusing by o	Second that ponse; surprised Id growth impacts for L	This process helps to figure real costs	
Still don't like A2 but surprised impacts were lower than expected	This has helped change my mind	Just what this for; thank Caltra	k you	Agreed	Many in group agree with idea of one lar meeting for Round	ge presenting same	This communication more important than including cutural resources as a metric
This group has been key; dialogue between different backgrounds great	Getting down to manageable # of alts: great accomplishment	As stakeholders voice is impor	s, our out to Ja	aime with	e: would love to et one-on-one		
D1 Geotech: Any benefit to sharing information from other groups' workshops?	MIG: Cultural resources group identified what would be of greatest value to tribal councils	Many questions deeper into me high level of su for process	etrics, Jaim impo documer		ave mostly heard upportive, a few neutral		
Great work on the analysis, much appreciated. Really helps the decision making process!	Looking forward to seeing the presentation and dialog with the Resighini Tribal Council next month.	support for p	process ern re. an what wa	age speaking e to determine n	I sooo appreciate this presentation. As the ew kid, I am grateful to have really understood the information	Thanks everyone for your time and work	

B3. Workshop 3

Last Chance Grade Permanent Restoration Project Alternatives Analysis Methodology Workshop #3 Summary of Results - Final

Submittal #SUB-030 July, 2021



EA# 01-0F280 Project EFIS# 0115000099 Del Norte County, U.S. 101, PM 12.0/15.5





Table of Contents

Ι.	Introduction	.1
	Workshop Purpose and Format	.1
	Workshop Attendance	.3
II.	Final Alternatives Assessment Results	.3
	A. Stakeholder Questions and Comments	.5
	Overall Process	.5
	Specific Alternatives	.6
	Alternative X	.6
	Alternative F	.7
III.	Polling on Level of Support	.8

Appendix

A:	Workshop	Materials
----	----------	-----------

B: Workshop Results

I. Introduction

Workshop Purpose and Format

The Last Chance Grade (LCG) Permanent Restoration Project is a project proposed by the California Department of Transportation (Caltrans) to find a permanent solution to the instability and roadway failure on a 3-mile segment of U.S. Highway 101 in Del Norte County. As part of the process in selecting a safe and reliable long-term solution to this problem, Caltrans conducted an alternatives analysis to determine which of the seven build alternatives should be studied further in the environmental impact analysis. The alternatives analysis process was developed with input from the four working groups. The analysis was based on criteria and performance measures related to the project's major objectives, which include providing a long-term safe and reliable roadway, reducing maintenance costs, and protecting the economy and natural and cultural resources. The analysis resulted in Alternatives X and F being selected for further study.

The purpose of the alternatives analysis was to:

- Assess the range of possible alternatives and determine how well they performed when evaluated using specific criteria and performance metrics
- Identify the technically and economically feasible alternatives for further detailed study in the environmental document
- Save time and resources by conducting detailed studies on a smaller footprint area
- Reduce the area and extent of ground-disturbing studies for selection of the final alternative
- Provide a higher level of certainty and lowered risk of schedule delay

Caltrans hosted a series of workshops to solicit and refine LCG stakeholder input on the methodology and criteria. The purpose of each round of workshops was as follows:

- Workshop Round 1: Present initial alternatives analysis methodology and obtain initial stakeholder input. Based on stakeholder input, consider data needed to achieve each metric, determine whether another metric could serve as a proxy, or if the metric is useful in differentiating one alternative from another.
- Workshop Round 2: Discuss initial alternatives analysis results and recommended alternatives for further study using refined methodology and criteria. Assess further refinements to methodology and criteria based on stakeholder input.
- Workshop Round 3: Share the final alternative analysis results and the alternatives selected for further study as completed using the refined criteria and methodology. Allow stakeholders to review and support the process and understand the alternatives selected. Assess the level of support for Caltrans' decision.

The structure of Rounds 1 and 2 of the process was to conduct the same workshop with each of the four working groups. These groups include:

- Cultural Resources Working Group: Members have responsibilities for cultural resources management.
- Biological Resources Working Group: Members have responsibilities for natural resource management and permitting.

- Last Chance Grade Partners: Members have land ownership and land management responsibilities.
- Congressman Huffman's Stakeholder Group: Members include representatives from local governments, tribal groups, businesses, agencies, and environmental groups who provide feedback to all the partners involved.

The first workshop of this series was conducted with each of the four working groups between December 14 and 17, 2020. Participants identified the metrics of greatest importance and identified additional metrics for consideration. The results of the workshops were documented in a summary report, dated February 2021, that was provided to workshop participants.

During the second round of workshops, which was again conducted with each of the four working groups between March 1 and 4, 2021, the Project Team presented the results of the initial alternatives analysis using the refined methodology based on stakeholder input, an assessment of each alternative, and solicited stakeholder input on these results.

Workshop 3 was convened as one workshop for all four working groups, so that everyone could hear each other's questions and comments. It was held using Webex and designed to be interactive. Participants viewed a presentation (Appendix A) on the alternatives analysis process, timeline, value, and results, including clarification on the alternatives either selected for or removed from further detailed study, and the reasons behind those selections.

The presentation explained how the alternatives analysis process was used to select alternatives for further study and it detailed why these alternatives were being studied further.

Criteria and performance metrics were grouped into four general categories. They included:

- **Core factors** identified as most important across all working groups. These included major trees including old growth redwoods, construction costs, and mitigation costs, and were weighted most heavily in the analysis.
- Operational factors: road closure potential and cost to maintain
- **Construction factors**: time to construct, cut and fill amounts, etc.
- Natural resource factors: impacts on animals, vegetation, and waters

The Project Team developed numeric-based metrics and identified high, medium, and low risk ranges with corresponding color-coding in red, yellow, and green. The lowest scores, coded green, were considered most desirable in terms of each of the metrics. The performance of each alternative was assessed based on the metrics and assigned weighting. The team also varied the assigned weights for the metrics and tested the results to demonstrate how weighting variations could change the score. Of the seven build scenarios under consideration, Alternatives F and X consistently ranked most desirable in terms of the metrics. Next steps will include environmental field studies; a value analysis/constructability review; a CEQA/NEPA scoping meeting; engineering and environmental technical studies; release of a draft Environmental Document; a public hearing on the draft document; and release of a Final Environmental Document.

For more information on the alternatives, see section II.A below, as well as the presentation reproduced in Appendix A.

Following the presentation, participants were asked to provide feedback using the videoconferencing Chat feature, answering the question: "What's still on your mind?" Participants were asked to share any lingering questions, comments, and requests for clarification. Stakeholders were asked to enter comments or questions, or, if they had no further questions and felt satisfied with the process and conclusions, they were asked to identify themselves and enter "Ok" in the Chat. Once all had responded, there was a ten-minute break while project staff entered a breakout room to clarify responses to the questions received. After the break, project staff provided responses to stakeholders' questions, and invited further questions or comments either via the Chat feature or through spoken discussion.

At the conclusion of the discussion, participants were asked to identify their level of support for the overall alternatives assessment process, the recommendations for further study of Alternatives X and F, and the recommendations to remove Alternatives L, A1, A2, G1 and G2 from further study. Options for levels of support included: highly supportive, somewhat supportive, neutral, somewhat unsupportive, or do not support. Stakeholders participating by phone, who were unable to participate in the polling, were contacted after the workshop with an opportunity to provide their responses. The full polling results are included in Appendix B.

Workshop Attendance

In addition to Caltrans District 1 and project team staff, the following organizations were represented at Workshop 3:

- California Coastal Commission
- California Department of Fish and Wildlife
- California State Parks
- City of Crescent City
- Community Representative Kurt Stremburg
- Crescent City-Del Norte Chamber of Commerce
- Del Norte County Board of Supervisors
- Del Norte Local Transportation Commission
- Elk Valley Rancheria
- Environmental Protection Information Center (EPIC)
- Friends of Del Norte
- Green Diamond Resource Co
- Humboldt County Association of Governments

- Humboldt County Board of Supervisors
- National Oceanic and Atmospheric Administration
- National Park Service
- Office of Representative Jared Huffman
- Office of Senator Mike McGuire
- National Park Service
- Save the Redwoods League
- State Water Resources Control Board
- Tolowa Nation
- US Army Corps of Engineers
- US Environmental Protection Agency
- US Fish and Wildlife Service
- Yurok Tribe
- **II. Final Alternatives Assessment Results**

The Project Team developed numeric metrics and identified ranges (high, medium, and low) with corresponding colors red, yellow, and green. High scores correlated with high impacts and were coded red. Scores in the medium range were coded yellow and low scores, considered most desirable, were coded green.

The Project Team assessed the performance of each alternative. The team also assigned weights and tested the results to demonstrate how weighting could influence the final score. The team looked at a variety of scenarios that changed the final scores but there were few modifications that resulted in a change in the rankings.

Alternatives X and F, which ranked the most desirable in overall performance, were recommended for further study. They are the best performers using the agreed-upon criteria and performance metrics. Due to their smaller project footprint, Caltrans will save \$10 million and can potentially reduce the project schedule by up to one year. Alternatives A1, A2, G1, G2, and L were found to perform less well and had higher potential impacts. As a result, they were recommended for removal from further study at this time. All have substantially higher environmental impacts; G1, G2, and L have an assessment of "medium" geotechnical risk, and both Alternatives A and G would have a much longer duration of construction.

There are two elements necessary for creating a long-term safe, reliable alternative at Last Chance Grade: landslide stabilization and avoidance. The Project Team described how the current process of making emergency repairs differed substantially from Alternatives X and F. Emergency repairs are localized and make use of very limited stabilization methods—chiefly retaining structures such as ground anchors and steel-reinforced concrete walls. Alternatives X and F, by contrast, both cover Last Chance Grade from end-to-end. Alternative X provides mitigation for the landslide and multiple purpose-engineered solutions including retaining structures, dewatering / subsurface drainage, and soil/rock removal, regrading, and benching. Alternative F provides landslide avoidance through creating a tunnel realignment, plus retaining structures and dewatering / subsurface drainage for stabilization at both portals.

Alternative X – Holistic Re-Engineering and Mitigation

Alternative X was developed at the request of the Federal Highway Administration (FHWA). FHWA wanted to ensure there was full consideration given to a holistic effort to reengineer a roadway generally along the current alignment to increase long-term stability through largescale dewatering, walls and other structures, terracing, alignment retreat in specific locations and other improvements. To date, most repairs and improvements made to Last Chance Grade have been in reaction to earth movement.

Alternative X had positive performance on most of the criteria and performance metrics. For example, Alternative X has the lowest construction cost and the smallest project footprint (in the ranking with Alternative F), limiting potential impacts. However, Alternative X performed relatively poorly on the operations metrics related to potential for road closure and maintenance costs, eliciting concerns from some participants. Caltrans responded to such concerns by noting its successful implementation of dewatering activities at other locations and intention to further develop and refine this alternative prior to the environmental document.

Alternative X is notably distinct from the current practice of continuing to repair the existing alignment. It is an intentionally engineered end-to-end alternative, adding a much wider range of purpose-built engineering elements to what has been deployed for emergency repairs, and approaching the entire slide holistically to shift from reactive to proactive mode. Alternative X may include an end-to-end underground dewatering system. At certain locations along its limits, it would retreat inland from the current alignment and be buffered by walls both uphill and

downhill. It would likely include multiple retaining structures including tiered walls, soldier pilelagging / ground anchors, and steel-reinforced concrete walls, and also remove soil and rock to allow for regrading at a flatter angle.

Alternative X is being studied further because it is currently considered technically feasible, with lower environmental impacts and costs relative to Alternatives A1, A2, G1, G2, and L. Caltrans has a fiduciary responsibility to study this alternative in more detail. Further study of Alternative X does not mean it would be built, only that it must be studied further to confirm feasibility.

Alternative F – LCG Tunnel

Alternative F includes approximately one mile of tunnel that runs generally parallel to the existing alignment to greatly reduce potential impacts to natural and cultural resources including old growth trees. While Alternative F is the second highest cost alternative, Alternative F has lower resource and construction impacts and performs well on operational metrics. Alternative F's relatively lower environmental impacts also correlate with reduced mitigation costs.

The tunnel would be designed based on solutions that have proven effective in similar areas and would be constructed to avoid the slide plane, with monitoring and safety systems in place. For stabilization at each portal, it would utilize tiered retaining walls and may require dewatering /subsurface drainage. Its south portal would be approached through a cut, with cross passages constructed between bores, and the north portal would have a bridge approach. Several examples were provided, including the Tom Lantos Tunnel at Devil's Slide in San Mateo County, California and the tunnel crossing the Bosphorus Strait in Istanbul, Turkey, which is constructed using a "seismic joint" system that can safety withstand geologic instability. At this time, it is anticipated that the tunnel would be constructed using a hard-rock tunnel boring machine (TBM), a high-tech solution which would create no surface disturbance along the alignment.

A. Stakeholder Questions and Comments

The bulk of the meeting provided an opportunity for participants to ask questions and share their comments. The following organizes and summarizes the questions and comments received. It is not intended as a transcription but serves to provide a summary of the response provided by Caltrans and the Project Team.

Overall Process

- *Question:* Is electing to move forward with studying Alternatives F and X a decision which has been made?
 - Project Team Response: It is the Project Team's recommendation. However, District leadership has been very clear that stakeholders must weigh in, and Caltrans is welcoming stakeholder feedback on that recommendation.
- Some participants expressed concern that it may be premature to remove more alternatives given that Alternative F is very expensive and it's uncertain whether Alternative X is feasible or would sufficiently stabilize the road to be worth pursuing. Alternative X will be a tough sell to the public; many people do not understand that Alternative X is different from what Caltrans is currently doing and are uncomfortable with the idea of having the road on or near the current alignment.

- Others expressed the opinion that while the concern and frustration is understandable, it's
 more cost-effective and time-saving to narrow the field, since studying more alternatives
 would increase project costs and lengthen the timeline for a solution to be found. They are
 willing to trust the engineers' expertise and feel that Caltrans has done their due diligence in
 terms of assessing the impacts and researching other sites in similar environments. They
 also agree that it's necessary to study Alternative X. It was stated that the process of
 choosing an alternative should be data driven, with a solution purpose-built for the
 geography, minimizing resource impacts as much as possible.
- It's important to clarify the distinction between alternatives on the west side of the ridge, and those on the east side which would have a much larger footprint. It would also be helpful to understand what is added to the timeline and cost to study a single other "eastside" alternative. The question can be asked: do we really want to add time, cost, and impacts to study options that already do not appear very feasible? There would be considerable lack of support for the east side alternatives due to the extensive environmental and other impacts.
 - Project Team Response: Studying one additional alternative would add \$10 million and one year. For context: studying Alternatives F and X would include about 150 acres. Once the east side is added, the study would include about 470 acres, due to terrain, amount of cut and fill, bridges, disposal areas needed, etc.
- It was noted that the public's concern about Alternative X is predicated on fear of a catastrophic failure of the entire hillside, which is considered to be unlikely; it would be helpful to clarify this.
 - The Project Team explained that it was clear from the beginning of the project that understanding the geology is a major risk factor. There is a possibility that both Alternatives F and X could potentially prove to be unfeasible, but this is considered a very small probability. If that does happen, Caltrans would reconsider other alternatives or develop new ones.
- Question: What are the estimated timelines for completion of Alternatives X or F?
 - Project Team Response: The estimated timelines for construction are 3.5 years for X, 7 years for F. Caltrans will work to reduce these timelines as much as possible, so the estimates may be reduced in the future.
- *Question:* if F is not feasible, could the alternatives currently considered for dismissal be ranked?
 - *Project Team Response:* They have been ranked; Alternatives A1 and A2 are the highest ranking of the alternatives removed from study, so they would likely be the next in line for consideration.

Specific Alternatives

Alternative X

• Concern was stated that some stakeholders and members of the public are not supportive of Alternative X, and that it will be difficult to convince them that it should be studied or considered. They are uncertain whether Alternative X is feasible or would sufficiently stabilize the road to be worth pursuing. To some it appeared unclear that Alternative X is different from what Caltrans is currently doing and they were uncomfortable with the idea of having the road on or near the current alignment.

- The Project Team once again clarified the distinction between Alternative X and the "no-build" option, which is what they are currently doing. The "no-build" option, which Caltrans is legally required to include as an option, but which is unfeasible as a longterm alternative, is continuing to repair the existing alignment, going back to the FHWA each time for just enough money to fix the current issues. Alternative X is an intentionally engineered end-to-end alternative, adding a much wider range of purpose-built engineering elements to what has been deployed for emergency repairs. It's looking at the whole slide holistically and shifting from reactive to proactive mode. While Alternative X could potentially have slightly higher long-term maintenance costs compared to the other alternatives, they would be a small fraction of the costs for continuing to repair the current alignment.
- Other stakeholders expressed that it is appropriate to study Alternative X, and that they trust the engineers' expertise and Caltrans' due diligence.
- *Question:* How would the wells used for dewatering be powered? There have been issues with insufficient power on the grade in the past for uses such as monitoring. And would these wells be an active or passive system?
 - Project Team Response: The preference would be for a passive system with intersecting drains and a pump at one end, but more study will be required to learn if this would be effective. Sufficient power would be made available, but again, the requirements won't be clear until more study has been completed.
- Question: Is there a ballpark estimate of the amount of water affected by the dewatering?
 - *Project Team Response:* This is not known yet; it would require onsite testing to determine firstly if dewatering is feasible, and secondly, what the volumes would be.
- It was suggested that, in order to provide long-term stability for Alternative X, buttressing would be required at the toe of the slide to protect against erosion at its base caused by ocean waves.

Alternative F

- Concern was stated that Alternative F is very expensive, and many members of the public are not supportive. However, it was noted that the lessened environmental impact justifies the additional expense.
 - The Project Team noted that alternatives A1, A2, G1, and G2 are also in the same price range, with much more environmental impact.
- Question: How long would the tunnel be?
 - Project Team Response: The current alignment is about 5,000 feet—just under a mile; approximately the same length as the Devil's Slide tunnel.
- Question: Is it one tunnel or two?
 - Project Team Response: Twin tunnels of the same diameter, with one for in each direction. The directions could be switched as necessary, in the event of an emergency.
- *Question:* If one tunnel failed or wasn't usable, are they wide enough to accommodate twoway traffic and bikes or would it be alternating one way?
 - Project Team Response: There would likely be one lane with wide shoulders in each tunnel, wide enough to allow for two directions in one tunnel, if necessary. The

Project Team could consider including bike lanes; doing so would require additional ventilation. Bicycle access would be provided no matter what. If proceeding with Alternative F, a separate bike path may be considered in addition.

- Stakeholder comment: Tunnels would not be hospitable for either pedestrians or bikers. There is currently a lot of bike use on the 101 corridor, so this needs to be planned for. If Alternative F is selected, Alternative X could be that trail but, as pointed out, it would still require maintenance.
- *Question:* Is it true that there is a geologic failure plane at 300 feet? Where is the tunnel alignment in relation to the deepest failure plane?
 - Project Team Response: Studies to date have encountered postulated failure planes, with the deepest at 275 feet. All possible efforts would be made to site the tunnel so that it does not cross these planes; if it is absolutely necessary to do so, there are technological solutions that could be added.
- *Question:* Has the articulated tunnel lining approach been tested in a real-world seismic scenario?
 - Project Team Response: Yes, the Bosphorus Strait tunnel in Istanbul shown as an example was completed three years ago. There has been significant seismic activity since with no issues.
- *Question:* Where is the disposal site for Alternative F? With 600,000 cubic yards of disposal, a dedicated site is needed.
 - Project Team Response: As described during the presentation, it is likely that the tunnel would be constructed using a hard-rock tunnel boring machine (TBM), a hightech solution which would create no surface disturbance along the alignment. A small stockpile of the soil disposed near the portal would be trucked out each day, so there would be no need for a separate disposal site next to the construction site. The soil removed would be clean material useful for fill or other applications.
- Question: What will become of the existing roadway if Alternative F goes forward?
 - This would be determined in coordination with the State Coastal Commission, California State Parks, and the National Park Service.
- *Question:* Would there be aesthetic design considerations to blend the tunnel portals in with the landscape?
 - Project Team Response: This is easily addressed; there are many things that could be done to make a portal blend in.
- *Question:* Does any type of wildlife—for instance, bats—use the type of tunnel at Devil's Slide likely to be used here?
 - Project Team Response: There would probably be controls to avoid nesting birds, etc., but because the tunnel would be an inhospitable environment, wildlife would likely be disinclined to settle there and would not be an issue. An additional benefit would be that wildlife would be able to roam freely above the tunnel.

III. Polling on Level of Support

Participant comments and feedback from the workshop indicated there was general support for the recommendation to proceed with further study of Alternatives F and X, and to remove

Alternatives L, A1, A2, G1 and G2 from further study at this time. There was concern voiced related to narrowing the field to only two build alternatives, based on perceptions that Alternatives F and X are not feasible, are too expensive, and/or lack popular support. However, the majority of stakeholders expressed trust in the process and satisfaction with progress made.

At the conclusion of the discussion, participants were asked to identify their level of support for the overall analysis process and conclusions. The polling was not considered a binding vote but was crucial to gauging the stakeholders' comfort in Caltrans' moving ahead with their recommendations based on the analysis. The stakeholders' support as partners in the process is vital to successfully creating a safe and reliable roadway at Last Chance Grade. Thirty-five (35) participants participated in the polling. Participants were asked to identify their level of support for the following topics. Levels of support were identified as supportive, somewhat supportive, neutral, somewhat unsupportive, and not supportive.

Through the polling, Caltrans concluded: Not all participants answered every question. A few had difficulties with technology during the meeting and shared their responses in follow-up emails to Caltrans.

- There was positive support for the process used to analyze the alternatives.
- All but two of 34 stakeholders supported further study of Alternative X. These stakeholders expressed their concerns and Caltrans is aware that local residents may share some of these same concerns.
- There was stakeholder support for further study of Alternative F.
- All but two stakeholders (out of 32), were supportive of Alternatives L, A1, A2, G1 and G2 being removed from further study.

The specific questions asked included:

- 1. What is your level of support for the overall process used to analyze the alternatives?
- 2. What is your level of support for Alternative X being studied further in the impact analysis?
- 3. What is your level of support for Alternative F being studied further in the impact analysis?
- 4. What is your level of support for Alternatives L, A1, A2, G1 and G2 being removed from further study?



Alternatives Analysis Methodology – Workshop #3

Thursday, April 22, 2021 2:00 p.m. – 4:30 p.m.

Workshop Objectives:

- Review and Endorse the Alternatives Assessment Methodology and Process
- Review and Confirm the alternatives selected by Caltrans (X & F) for further study in the impact analysis

Торіс	Speaker	Discussion Tool
Welcome and Agenda Review	Jaime Matteoli, Caltrans Joan Chaplick, MIG	Chat and Raise Hands
Review Alternatives Process & Results	Dina Potter, HNTB John Cook, ICF	Chat and Raise Hands
Review Alternatives X & F and why they were selected for further study	Dina Potter, HNTB John Cook, ICF	Chat and Raise Hands
Review Alternatives L, A1, A2, G1 & G2 and why they were not selected for further study	John Cook, ICF	Chat and Raise Hands
Group Discussion	Joan Chaplick, MIG All participants	Chat
Poll Level of Support	Joan Chaplick, MIG Karen Wang, HNTB	Polling
Discuss Next Steps	Jaime Matteoli	Chat and Raise Hands

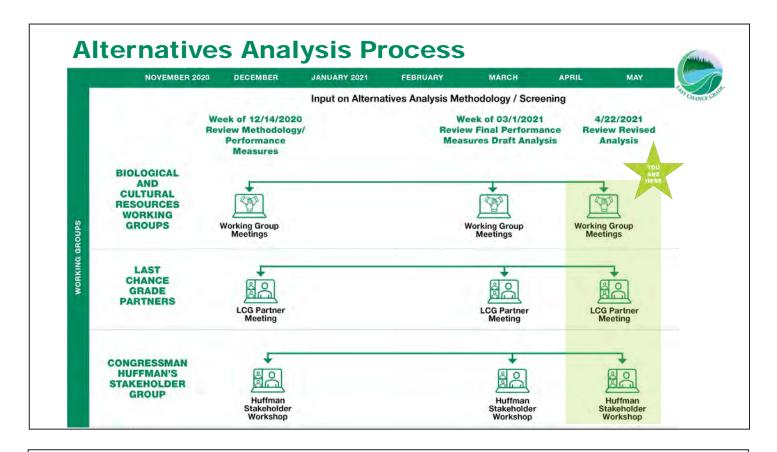




Workshop Objectives

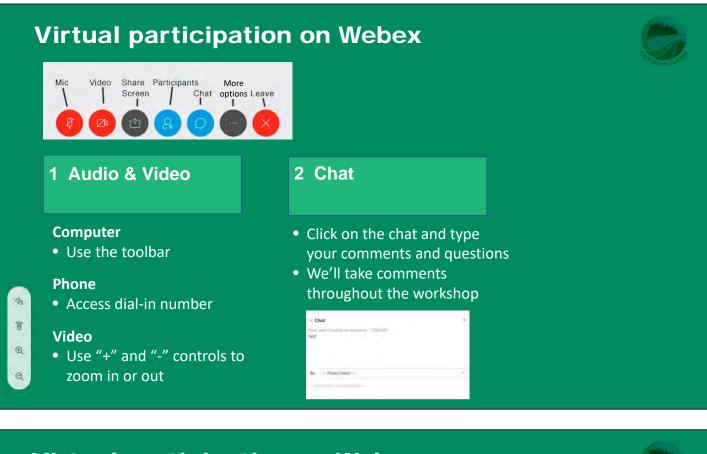
- Review and support the Alternatives Assessment Process
- Understand the alternatives (F and X) selected by Caltrans for further detailed study in the environmental document
- Assess the level of support for Caltrans' decision
- Hear from each other and share perspectives





Agenda

- Review alternatives analysis process and results
 - Alternatives F and X and why they were selected for further detailed study
 - Alternatives A1, A2, G1, G2 and L and why they <u>were not</u> selected for further detailed study
- Stakeholder Questions and Comments
- Polling on Levels of Support
- Next Steps



Virtual participation on Webex




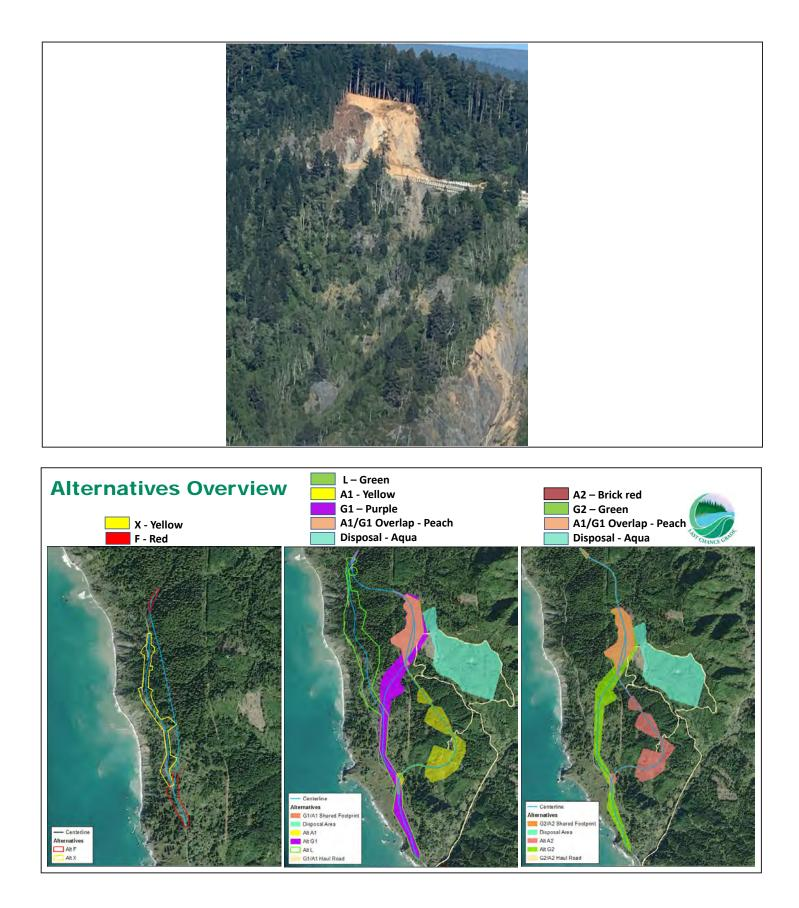
Participants

- Select icon on the toolbar to open the participants' window
- Select 'Raise Hand' button

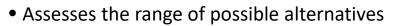
Q Search		
MM O Maria Mayer Me	٢	
KWI & Karen Wang Host		
🧤 🖓 Joan Chaplick		

Note: The following 3 slides depict a field trip to Last Chance Grade provided on April 21, 2021, with Caltrans' Chief Deputy Director, James Davis, in attendance, showing substantial progress made on recent repairs to damaged caused by landslides





Value of Alternatives Assessment to Identify Alternatives for Further Detailed Studies



- Identifies the technically and economically feasible alternatives for further detailed study in the environmental document
- Saves time and resources by conducting detailed studies on a smaller footprint area
- Reduces the area and extent of ground-disturbing studies for selection of final alternative
- Provides higher level of certainty, lowered risk of schedule delay

Final Alternatives Assessment Results

- F and X are top two in overall performance
 - F ranks high in all factors (landslide avoidance)
 - X strong except in Operations (landslide mitigation)
 - All other alternatives perform lower than F or X

	X	L	F	A1	A2	G1	G2
Core Factors (Trees, Construction and Mitigation Costs)	1	3	2	3	3	7	3
Operational Factors	6	6	1	1	1	4	4
Construction Factors (Time to Construct, Cut and Fill, etc)	2	3	1	5	3	5	5
Natural Resource Factors (Animals, Vegetation, Waters)	2	3	1	4	4	6	6
All Factors Together	2	5	1	4	4	7	6

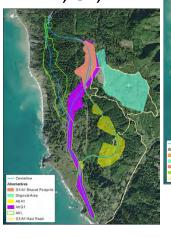


Why Not Further Study A1/A2, G1/G2, L?

F and X

- All have substantially higher environmental impacts
- Gs and L have "medium" geotechnical risk
- As and Gs have longer construction duration

A1, G1, L



A2, G2

Why Further Study F and X?

- Best performers using agreed criteria
- Saves \$10M this year
- Reduces environmental schedule by one year
 - 2026 becomes 2025
- Reduces risk of delays and cost increases



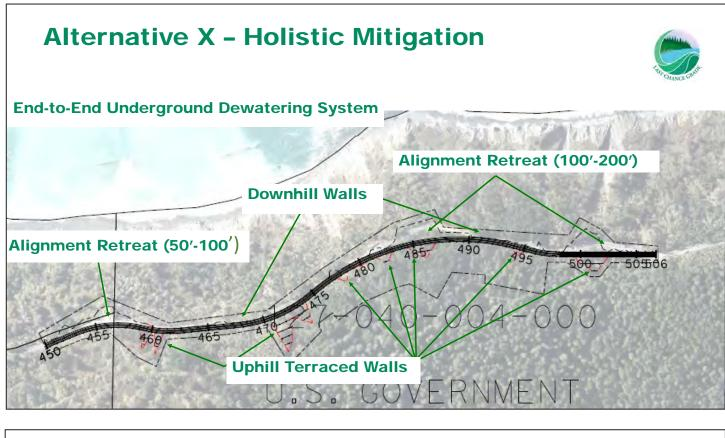
Why is X Being Studied Further?




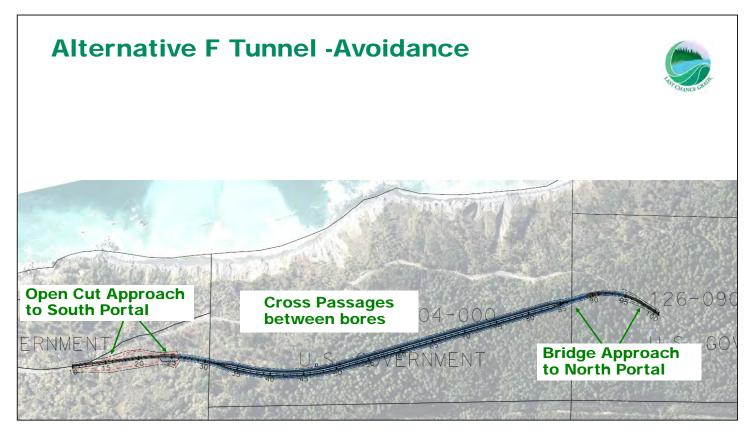
- Environmental document must include a reasonable number of alternatives that are technically and economically feasible with fewer environmental impacts – currently F and X are the most feasible
- X is currently technically feasible with lower environmental impacts and costs relative to A1/A2, G1/G2 and L. Caltrans has a fiduciary responsibility to study this alternative in more detail
- Further study of X does not mean it will be built!

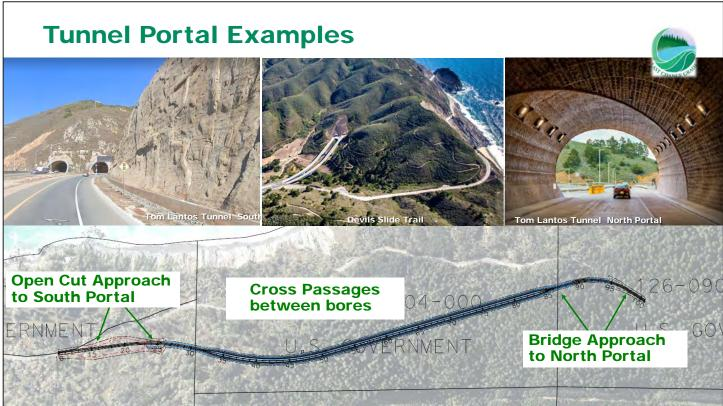
Landslide Stabilization and Avoidance


Emergency Repairs Alternative X Alternative F End-to-End Localized End-to-End 1. Avoidance – Realignment 1. Avoidance - None 1. Avoidance – Mitigation w/ Tunnel 2. Stabilization 2. Stabilization 2. Stabilization at Portals Retaining structures Retaining structures • Retaining structures - Soldier pile-lagging/ ground - Tiered walls Tiered walls anchors – Soldier pile-lagging/ Dewatering/Subsurface - Steel-reinforced concrete ground anchors - Steel-reinforced concrete walls Drainage walls Dewatering/ Subsurface Drainage Soil/Rock Removal – Regrade at a flatter angle Benching














What's still on your mind?

Participants, please take a moment to:

- Enter any thoughts and questions in the chat.
- We'd like a response from everyone
- If you don't have a question, please enter "ok" in the chat.

Polling Slides - 4 Questions

- 1. Level of support for the <u>overall process</u> used to analyze the alternatives
- 2. Level of support for X being studied further in the impact analysis
- 3. Level of support for F being studied further in the impact analysis
- 4. Level of support for L, A1, A2, G1 and G2 being removed from further study

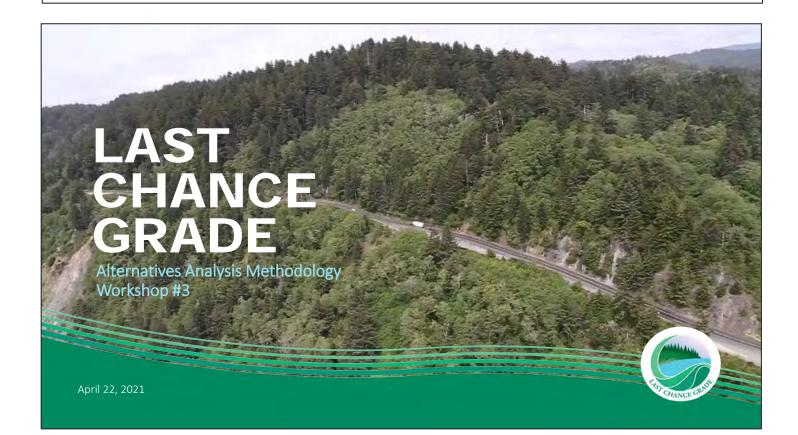




Next Steps



- Environmental field studies
- Value Analysis/ Constructability review
- CEQA/ NEPA scoping meeting
- Engineering and environmental technical studies
- Draft Environmental Document
- Public Hearing
- Final Environmental Document



Appendix B. Workshop Results

Last Chance Grade Permanent Restoration Project Alternatives Analysis Methodology – Workshop #3 Thursday, April 22, 2:00-4:30 p.m. Record of Stakeholder Invitations and Attendance

Attended—Stakeholders

California Coastal Commission

- Tamara Gedik, Coastal Program Analyst
- Amber Leavitt, Transportation Program Analyst
- Bob Merrill, North Coast Director

California Department of Fish and Wildlife

 Jennifer Olson, Senior Environmental Scientist, Coastal Conservation Planning

California State Parks

- Amber Barton, Associate State Archaeologist
- Victor Bjelajac, District Superintendent II
- Rosalind Litzky
- Amber Transou, Environmental Scientist North Coast Redwoods District
- Carol Wilson, Environmental Scientist

City of Crescent City

- Ray Altman, Council Member
- Jason Greenough, Mayor

Community Representative

• Kurt Stremberg

Crescent City-Del Norte Chamber of Commerce

• Cindy Vosburg, Executive Director

Del Norte County Board of Supervisors

• Valerie Starkey, Supervisor, District 2

Del Norte Local Transportation Commission

- Gerry Hemmingsen, Commissioner; Del Norte County Board of Supervisors, Distict 4
- Tamera Leighton, Director

Elk Valley Rancheria

- Kevin Mealue, Cultural Resource Specialist
- Crista Stewart, Tribal Historic Preservation Officer (THPO)
- Richard Warner, Transportation, Vice Chairman

EPIC

• Tom Wheeler, Executive Director

Friends of Del Norte

• Don Gillespie

- Green Diamond Resource Co
- Craig Compton, North Coast Director

Humboldt County Association of Governments

• Gordon Johnson, Council Member, City of Rio Dell

Humboldt County Board of Supervisors

• Steve Madrone, Supervisor, 5th District

National Oceanic and Atmospheric Administration Mike Kelly, Fisheries Biologist

National Park Service

- Keith Bensen, Fish and Wildlife Biologist, Redwood National Park
- Kevin McCardle, Historical Landscape Architect
- Steve Mietz, Superintendent, Redwood National and State Parks
- Saylor Moss, Historical Landscape Architect

Office of Representative Jared Huffman

- Ciara Emery, Field Representative
- John Driscoll, District Representative

Office of Senator Mike McGuire

- May Johnson
- Kerrie Lindecker, District Director / Communications Coordinator

Redwood National Parks

David Roemer, Deputy Superintendent

Save the Redwoods League

• Richard Campbell, Director of Restoration

State Water Resources Control Board

 Susan Stewart, North Coast Regional Water Control Board

Tolowa Nation

Charlene Storr, North Coast Director

US Army Corps of Engineers

• Daniel B. Breen, Senior Regulatory Project Manager

US Environmental Protection Agency

• Carolyn Mulvihill, NEPA Reviewer - Transportation

US Fish and Wildlife Service

• Gregory Schmidt, Fish and Wildlife Biologist

Yurok Tribe

 Rosie Clayburn, Tribal Historic Preservation Officer (THPO)

Last Chance Grade Alternatives Analysis Methodology, Workshop #3 – Attendance Record

Attended—Project Staff

Caltrans District 1 Staff

- Steven Croteau, Senior Environmental Planner, North Region Environmental
- Kellie Eldridge, Environmental Planner
- Alexis Kelso, Project Planning Liaison
- Jaime Matteoli, Last Chance Grade Project Manager
- Charlie Narwold, Chief of Geotechnical Services

Project Team (Consultants)

<u>HNTB</u>

- Mala Ciancia, Principal Tunnel Geologist
- John Litzinger, Group Director / Senior Project Manager
- Dina Potter, Project Manager
- Karen Wang, Associate Vice President

<u>ICF</u>

• John Cook, Environmental Planning Principal

Area West Environmental

Aimee Dour-Smith

MIG, Inc.

• Joan Chaplick, Public Engagement Manager

• Maria Mayer, Senior Project Associate

National Center for Conflict Resolution

• Joy Keller-Weidman, Senior Program Manager

Last Chance Grade Alternatives Analysis Methodology, Workshop #3 – Attendance Record

Page 2

Invited, Did Not Attend—Stakeholders

C. Renner Petroleum

• Sabina Renner, CEO / Secretary

California Coastal Commission

• Tami Grove, Transportation Program Manager

California Highway Patrol

• Lieutenant Larry Depee, Commander

California State Parks

- Greg Collins, Supervisor, Cultural Resources Program, North Coast Redwoods District
- Shannon Dempsey, North Coast Redwoods District
- Lathrop Leonard, Forester I
- Brett Silver, District Superintendent I
- Keith Slauson, Ecologist

County of Del Norte

 Heidi Kunstal, Community Development Director (contacted re replacement for prior representative Taylor Carsley, Planner, who no longer works for County)

Del Norte County Board of Supervisors

• Bob Berkowitz, Vice-Chair, Supervisor, District 5 (Board represented by alternate Valerie Starkey)

National Oceanic and Atmospheric Administration

- Dan Free, Fisheries Biologist
- Jeffrey Jahn, Branch Chief, West Coast Regional Office (briefed by Mike Kelly, who did attend)

National Park Service

- David Best, GIS Coordinator, Redwood National Park
- Leonel Arguello, Chief, Resource Management and Science

Redwood National Parks

Karin Grantham, Chief, Resource Management and Science

Resighini Rancheria

- Kathy Dowd, THPO, Councilperson
- Moonchay Dowd, Vice-Chairperson, General Assistance Program (GAP) Manager
- Shaunna McCovey, Director of Natural Resources & Governmental Affairs
- Bradford Norman, Wetlands Coordinator
- Megan Van Pelt, Executive Director

Invited, Did Not Attend—Caltrans District 1 Staff

- Tim Keefe, Senior Environmental Planner
- Clayton Malmberg
- Matt Smith, Desiign
- Alexandra Thiel, Environmental Planning, Biologist
- Stacey Zolnoski, Associate Environmental Planner / Archaeologist

Last Chance Grade Alternatives Analysis Methodology, Workshop #3 – Attendance Record

Rumiano Cheese

Gary Smits

Tolowa Dee-ni' Nation

- Leann Babcock, Chair
- Zack Chapman, TERO Director
- Tim Hoone, Transportation Planning Director
- Karin Levy, Cultural Resource Specialist
- Amanda O'Connell, Tribal Historic Preservation Officer (THPO)
- Erika Partee, Natural Resources Director
- Marvin Richards, Senior Tribal Council

Tolowa Nation

- Max Keyes, Chairman
- Raja Storr

US Army Corps of Engineers

- Sarah M. Firestone
- L.K. Sirkin, Lead Biologist

US Environmental Protection Agency

Jennifer Siu, Wetlands Section

Yurok Tribe

- Don Barnes, Director, Office of Self-Governance
- Suzanne Fluharty, Division Manager, Community and Ecosystem
- Matthew Hanington, Water Division Manager
- Dave Hillemeier, Director, Fisheries Department
- Joseph James, Chairman
- Grant Klopmeyer, Transportation Planner
- Louisa McCovey, Environmental Director
- Richard Nelson, Director, Watershed Restoration
- Samantha Reid, Cultural Resource Specialist
- Chris West, Senior Wildlife Biologist

Last Chance Grade Working Group Alternatives Analysis Methodology Workshop 3 - Polling Results											
Quartitur	Highly su	upportive	Somewhat supportive		Neutral		Somewhat unsupportive		Do not	support	Total #
Question	%	#	%	#	%	#	%	#	%	#	Total #
1. What is your level of support for the overall process used to analyze the alternatives?	57%	20	34%	12	9%	3	0%	0	0%	0	35
2. What is your level of support for X being studied further in the impact analysis?	65%	22	18%	6	12%	4	0%	0	6%	2	34
3. What is your level of support for F being studied further in the impact analysis?	73%	22	17%	5	10%	3	0%	0	0%	0	30
4. What is your level of support for L, A1, A2, G1 and G2 being removed from further study?	38%	12	34%	11	22%	7	6%	2	0%	0	32

ATTACHMENT C

MEMORANDUM: ENVIRONMENTAL CONDITIONS – CONSTRAINTS MAP (APRIL 2021)

SAMPLE GIS MAP ANALYSIS

Last Chance Grade Permanent Restoration Project Environmental Conditions – Constraints Map Final

Submittal #020

March 4, 2021

Visual Check 03/26/21

Dina Potter

Include names/dates of file referenced thar are ported on AGOL.

EA# 01-0F280 Project EFIS# 0115000099 Del Norte County, U.S. 101, PM 12.0/15.5





DRAFT MEMORANDUM

То:	California Department of Transportation (Caltrans), District 1: Jaime Matteoli, Steve Croteau, Kellie Eldridge, Ali Thiel HNTB: Dina Potter, John Litzinger, Karen Wang
From:	Project Environmental Consultant Team:
	ICF: John Cook, Eric Link, Manna Warburton
Date:	April 1, 2021
Re:	Environmental Conditions – Constraints Map (165.05.15)

ICF has compiled a map of preliminary environmental constraints (constraints map). The purpose of the constraints map is to help inform the alternatives analysis and initial design, leading to preparation of the draft environmental document.

ICF has compiled the constraints map in electronic format, specifically ArcGIS Online (sometimes known by the acronym "AGOL"). The electronic format facilitates sharing of this vital information among the entire project development team, any periodic updating of project information, and incorporating new information that may be obtained. ICF's initial preparation of the constraints map reflected Environmental Survey Limits (ESL) for each project alternative current as of February 2021 (referred to internally as "Revision 4"). The ESL includes all areas where ground disturbance is anticipated, including cut and fill areas, temporary construction easements, disposal areas, and haul roads. The GIS tool allows for users to see (and calculate) how specific alternatives overlay various environmental resource areas (described below) and thus to test how modifications to such alternatives change potential impacts on resources constraining the design.

As further detailed in Table 1 below, the content of the constraints map includes "base" information about existing features, including the existing roadway (US 101), haul roads and culverts within the Green Diamond Resource Company (GDRC) portion of the project area, and boundaries of the National and State Parks (including designated trails).

The majority of constraints concern biological resources. Habitats of botanical and wildlife species of concerns are drawn from the California Natural Diversity Database (CNDDB), the United States Fish and Wildlife Service, and other sources including those provided by Caltrans District 1. The constraints map also includes relevant information such as the extent of the Coastal Zone and planned timber harvest areas within GDRC land.

ArcGIS Online Data Layer Name	Source	Date
Project Engineering Information		
LCG V4 Alternatives ROW Footprints Compiled 20210128	HNTB - ArcGIS Online Shared Layer	2/15/2021
LCG V4 Alternatives Disposal Sites Compiled 20210128	HNTB - ArcGIS Online Shared Layer	2/5/2021
Ortho Aerial 2016 Footprint Tile Index - Pure Vector	HNTB - ArcGIS Online Shared Layer	11/12/2020
Access Roads Compiled V4	HNTB - ArcGIS Online Shared Layer	2/8/2021
Existing Exploration Access Paths - Road	HNTB - ArcGIS Online Shared Layer	2/4/2021
Existing Exploration Access Paths - name	HNTB - ArcGIS Online Shared Layer	2/4/2021
Natural Resource Information		
LCG Vegetation	Caltrans	2/8/2021
MAMU Critical Habitat	United States Fish and Wildlife Service	9/17/2020
MAMU Habitat on Green Diamond Resource Company Property	Caltrans/Green Diamond Resource Company ¹	9/30/2020
Caltrans_LCG_Geo_P2_Veg_Types	Caltrans	10/15/2019
Caltrans_LCG_Geo_P2_Rare_Plants	Caltrans	9/30/2019
Rare Plants GDRC	Caltrans/Green Diamond Resource Company	2/10/2021
DNCRSP - Plants	Caltrans/Redwood National & State Parks ²	5/13/2020
Wolf's evening-primrose (Oenothera wolfii)	Caltrans/Redwood National & State Parks	5/13/2020
Salmonid Species Distribution	Green Diamond Resource Company	5/13/2020
Coastal Marten	Coastal Marten Connectivity Analysis (https://www.fws.gov/arcata/shc/marte n/)	10/1/2020
Natural Landscape Blocks - California Essential Habitat Connectivity (CEHC) [ds621]	ESPI Are CIS On Line/Celifernia	3/19/2020
Potential Riparian Connections - CEHC [ds622]	ESRI Arc GIS On Line/California Department of Fish and Wildlife	2/12/2020
Natural Areas Small - California Essential Habitat Connectivity (CEHC) [ds1073]		2/12/2020
LCG CNDDB - Plants	California Department of Fish and Wildlife	1/1/2021

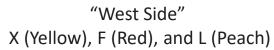
Table 1: Initial Data Sources for Last Chance Grade Constraints Mapping

¹ All data regarding Green Diamond Resource Company was provided to the ICF team via Caltrans.

² All data regarding Redwood National and State Parks was provided to the ICF team via Caltrans.

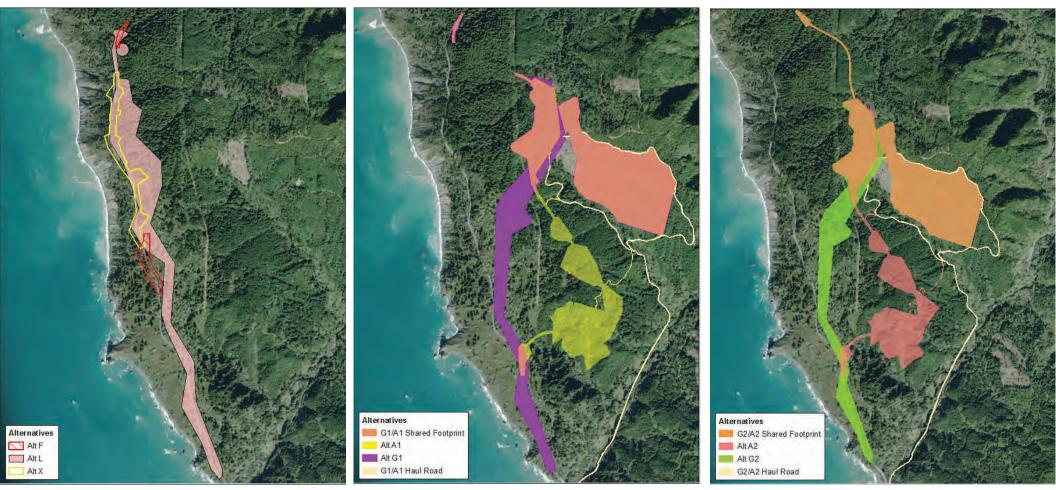
ArcGIS Online Data Layer Name	Source	Date
LCG CNDDB - Animals	California Department of Fish and Wildlife	1/1/2021
NSO Activity Center	California Department of Fish and Wildlife	11/17/2020
Other Information		
State and National Parks	California Protected Areas Database (CPAD) <u>www.Calands.org</u>	6/30/2019
Park Trails	HNTB - ArcGIS Online Shared Layer	1/6/2021
Inland Coastal Zone	HNTB - ArcGIS Online Shared Layer	6/30/2020
Green Diamond Road Network	HNTB - ArcGIS Online Shared Layer	1/6/2021
GDRCO Harvest Planning 10yr	Caltrans/Green Diamond Resource Company	6/4/2020
Hydrography	Caltrans/Green Diamond Resource Company	5/13/2020
Culvert Locations (GDRC)	Caltrans/Green Diamond Resource Company	6/19/2020

Alternatives Overview

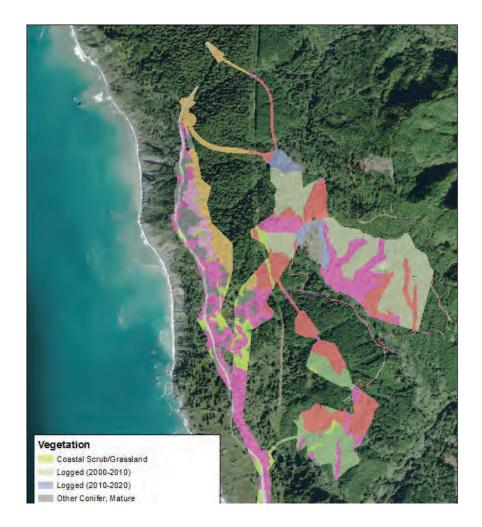


A1 and G1

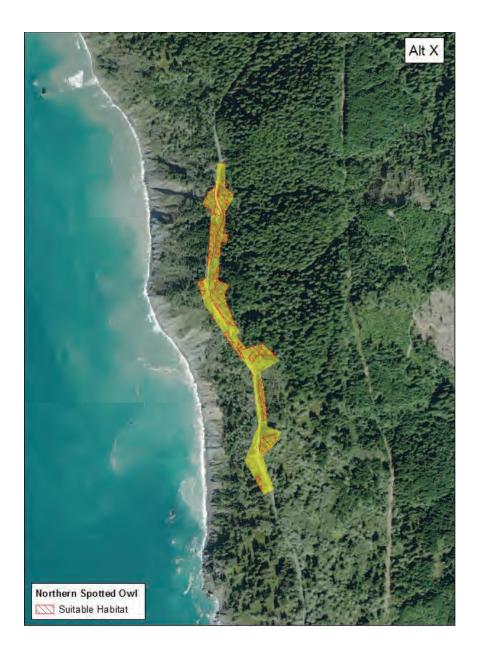
A2 and G2



Vegetation Overview

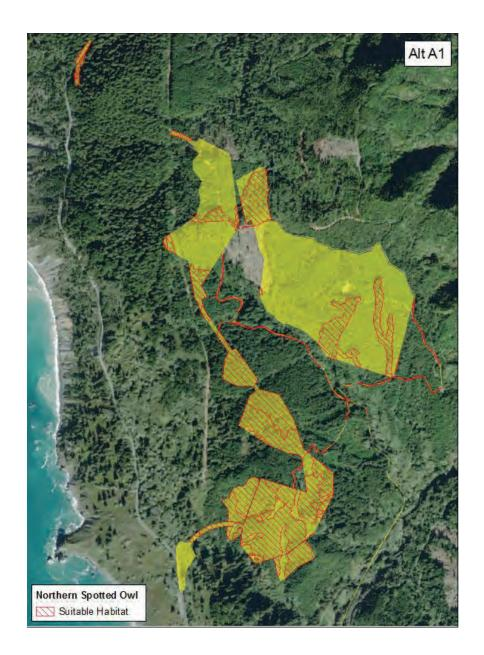


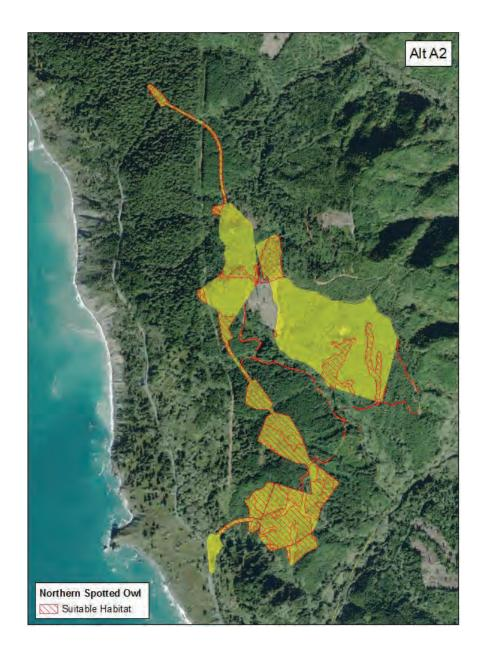
Northern Spotted Owl Habitat Overview

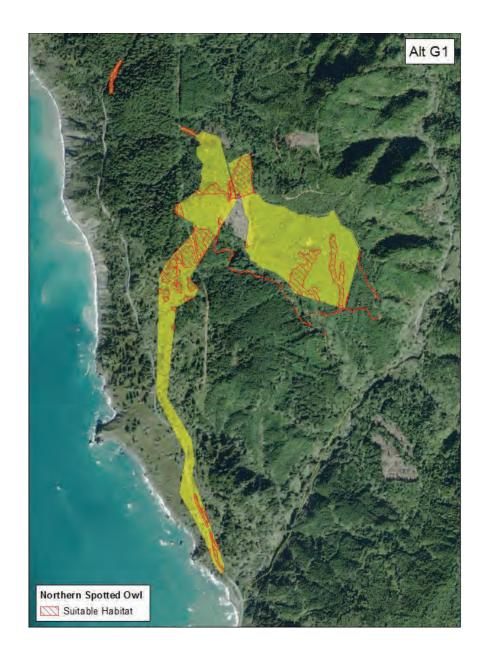










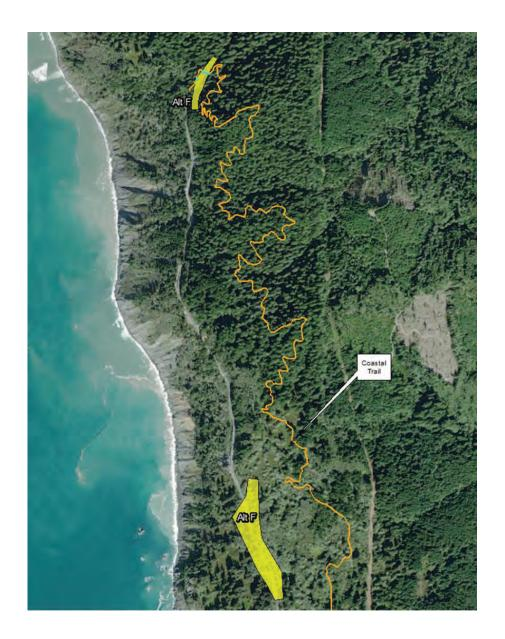




Trails













ATTACHMENT D

ALTERNATIVES ANALYSIS RESULTS WORKSHEET – FEBRUARY 2021

Performance Measures	x	L	F	A1	A2	G1	G2	Factor Weight
CORE FACTORS	~	_			<i>,</i> .=			8
Trees (Sum of all Redwoods [incl GDRC MAMU	13.9	72.5	1.6	2.3	4.7	4.9	7.2	5
Preserve] + Other Mature Conifers - acres)								-
Normalized Score	3	5	1	1	3	3	3	
Trees Weighted Score (Normalized Score x Factor			_	_				
Weight)	15	25	5	5	15	15	15	
Cost to construct, millions	\$220	\$360	\$930	\$1,078	\$690	\$880	\$520	5
Normalized Score	1	1	5	5	3	5	3	
Cost to Construct Weighted Score	5	5	25	25	15	25	15	
Cost of Mitigation	Medium	Very High	Medium	Very High	Very High	Very High	Very High	5
Normalized Score	3	5	3	5	5	5	5	
Cost of Mitigation Weighted Score	15	25	15	25	25	25	25	
Total Score, Core Factors	35	55	45	55	55	65	55	
Best Possible Core Factors Score								
15								
Worst Possible Core Factors Score								
75		L	F	A1	A2	G1	G2	
Alternative Ranking 1-7, Core Factors only	1	3	2	3	3	7	3	
								Factor
OPERATIONAL FACTORS	X	L	F	A1	A2	G1	G2	Weight
Road Closure Potential	Н	Н	L	L	L	М	M	4
Normalized Score	5	5	1	1	1	3	3	
Road Closure Weighted Score	20	20	4	4	4	12	12	

								Factor
Performance Measures	Х	L	F	A1	A2	G1	G2	Weight
Cost to Maintain (relative to existing)	Н	Н	L	L	L	М	М	1
Normalized Score	5	5	1	1	1	3	3	
Cost to Maintain Weighted Score	5	5	1	1	1	3	3	
Traffic Mobility	Н	н	L	L	L	М	М	3
Normalized Score	5	5	1	1	1	3	3	
Traffic Mobility Weighted Score	15	15	3	3	3	9	9	
Total Score, Operational Factors	40	40	8	8	8	24	24	
Best Possible Operational Score								
8								
Worst Possible Operational Score								
40								
Alternatives Ranking (1-7), Operational Factors								
only	6	6	1	1	1	4	4	
CONSTRUCTION FACTORS	Х	L	F	A1	A2	G1	G2	Factor Weigh
Footprint Size (acres)	35.7	167.5	15.4	359.9	371.6	348.7	359.5	4
Normalized Score	1	3	1	5	5	5	5	
Footprint Size Weighted Score	4	12	4	20	20	20	20	
Time to Construct (years)	3.5	3.5	7	5	3	5	3	3
Normalized Score	3	3	3	3	3	3	3	
Time to Construct Weighted Score	9	9	9	9	9	9	9	
CY of cut/fill deposited within project area	0	0	0	6.8M	7.1M	5.6M	5.9M	4
Normalized Score	1	1	1	5	5	5	5	
CY cut/fill deposited onsite weighted score	4	4	4	20	20	20	20	

								Factor
Performance Measures	Х	L	F	A1	A2	G1	G2	Weight
CY of cut/fill to be deposited offsite	400K	2.4M	650K	0	0	0	0	4
Normalized Score	3	5	3	1	1	1	1	
CY cut/fill deposited off site weighted score	12	20	12	4	4	4	4	
Trail Relocation Potential (number of trail	3	7	2	4	2	3	3	2
intersections)	5	/	2	4	2	5	5	2
Normalized Score	3	5	1	3	1	3	3	
Trail Relocation Weighted Score	6	10	2	6	2	6	6	
Total Score, Construction Factors	35	55	31	59	55	59	59	
Best Possible Construction Score								
17								
Worst Possible Construction Score								
85								
Alternatives Ranking (1-7), Construction Factors								
only	2	3	1	5	3	5	5	
								Factor
NATURAL FACTORS	x	L	F	A1	A2	G1	G2	Weight
Other Vegetation-Related Natural Factors (Exclude		_				01	U2	Weight
Other Vegetation-Related Natural Pactors (Exclude	S REUWOOD				<u>sues</u>			
Red Alder (Parks + GDRC) (acres)	12.3	61.1	8.0	69.4	69.4	102.9	103.2	3
Normalized Score	1	3	1	3	3	5	5	
Red Alder Weighted Score	3	9	3	9	9	15	15	
Coastal Scrub/Grassland (Parks + GDRC) (acres)	2.5	19.7	0.5	6.0	6.0	23.2	23.4	3
Normalized Score	1	5	1	1	1	5	5	
Coast Scrub/Grassland Weighted Score	3	15	3	3	3	15	15	
New Edges - Natl + State Parks (miles)	1.4	2.7	1.7	0.8	0.5	2.2	1.9	3
Normalized Score	1	5	3	1	1	3	3	
New Edges - Natl + State Parks Weighted Score	3	15	9	3	3	9	9	

Performance Measures	х	L	F	A1	A2	G1	G2	Factor Weight
		_						- 0 -
New Edges - GDRC (miles)	0.0	0.0	0.0	2.2	2.5	1.0	1.3	1
Normalized Score	1	1	1	5	5	3	3	
New Edges - GDRC Weighted Score	1	1	1	5	5	3	3	
Other Green Diamond Land (e.g., logged 2000- 2010, logged 2010-2020, other conifer young, and			-					
young redwood) (acres)	0	0	0	273.3	282.9	192	200.2	2
Normalized Score	1	1	1	5	5	5	5	
Other Green Diamond Land Weighted Score	2	2	2	10	10	10	10	
Total Score, Other Vegetation-Related Natural Factors	12	42	18	30	30	52	52	
Best Possible Other Vegetation Score								
12								
Worst Possible Other Vegetation Score								
60								
Alterantives Ranking (1-7), Vegetation Factors only	1	5	2	3	3	6	6	
Wildlife-Related Natural Factors	х	L	F	A1	A2	G1	G2	Factor Weight
MAMU Occupied Habitat (acres)	0.0	0.0	0.0	0.4	0.4	0.4	0.4	4
Normalized Score	1	1	1	1	1	1	1	
MAMU Occupied Habitat Weighted Score	4	4	4	4	4	4	4	
MAMU Designated Critical Habitat (acres)	57.2	137.7	13.7	7.60	10.0	54.8	57.1	2
Normalized Score	3	5	1	1	1	3	3	
MAMU Critical Habitat Weighted Score	6	10	2	2	2	6	6	

· · ·								Factor
Performance Measures	х	L	F	A1	A2	G1	G2	Weight
Marten Core habitat (acres)	17.2	36.6	2.4	44.70	56.9	46.1	56.2	3
Normalized Score	3	3	1	3	3	3	3	
Marten Core Habitat Weighted Score	9	9	3	9	9	9	9	
Potential to Disrupt Wildlife Connectivity (Rating)	Low (1.5)	Low (2)	Low (1.0)	High (4.5)	High (5)	High (3.5)	High (4)	3
Normalized Score	1	1	1	5	5	5	5	
Wildlife Connectivity Weighted Score	3	3	3	15	15	15	15	
NSO Suitable Habitat (acres)	14.0	72.5	3.9	146.6	152.5	72.6	79.2	4
Normalized Score	1	3	1	5	5	3	3	
NSO Suitable Habitat Weighted Score	4	12	4	20	20	12	12	
Total Score, Wildlife-Related Natural Factors	26	38	16	50	50	46	46	
Best Possible Wildlife Score								
16								
Worst Possible Wildlife Score								
80								
Alternatives Ranking (1-7): Wildlife Factors only	2	3	1	6	6	4	4	
Waters-Related Factors	x	L	F	A1	A2	G1	G2	Factor Weight
New Tributary Crossings (number of crossings)	0	1	0	7	8	5	7	3
Normalized Score	1	1	1	3	3	3	3	
New Tributary Crossings Weighted Score	3	3	3	9	9	9	9	
Wilson Creek Watershed Disturbance (acres)	1	66.2	4.5	159	177.6	83.6	91.2	1
Normalized Score	1	3	1	5	5	3	3	-
Wilson Creek Watershed Disturbance Weighted	-)						1
Score	1	3	1	5	5	3	3	

Lee Hojeet Alterantives Analysis Results Workshe								Factor
Performance Measures	х	L	F	A1	A2	G1	G2	Weight
Total Score, Waters-Related Natural Factors	4	6	4	14	14	12	12	
Best Possible Waters Score								
4								
Worst Possible Waters Score								
20								
Alternatives Ranking (1-7): Waters Factors only	1	3	1	6	6	4	4	
								Factor
	х	L	F	A1	A2	G1	G2	
Total Score, All Natural Factors (Vegetation +	<u> </u>	L	F	AI	AZ	GI	GZ	Weight
Wildlife + Waters)	42	86	38	94	94	110	110	
Best Possible Natural Factors Score	42	00	50	<u> </u>	<u> </u>	110	110	
32								
Worst Possible Natural Factors Score								
160	Х	L	F	A1	A2	G1	G2	
Alternatives Ranking (1-7): All Natural Factors	2	3	1	4	4	6	6	
ALL FACTORS SUMMARY RESULTS								
	Х	L	F	A1	A2	G1	G2	
ALL FACTORS COMBINED - WEIGHTED	152	236	122	216	212	258	248	
Best Possible Score								
72								1
Worst Possible Score								
360								
Alterantives Ranking (1-7): All Factors Combined	2	5	1	4	3	7	6	

Performance Measures	х	L	F	A1	A2	G1	G2	Factor Weight
SENSITIVITY CALCULATIONS								
	Х	L	F	A1	A2	G1	G2	
ALL FACTORS COMBINED - ALL FACTORS								
WEIGHTED EQUALLY (3)	147	225	105	207	201	243	237	
Best Possible Score								
72								
Worst Possible Score								
360								
Alternatives Ranking (1-7): All Factors Equal								
Weight	2	5	1	4	3	7	6	
	Х	L	F	A1	A2	G1	G2	
Core Factors + Natural Factors	77	141	83	149	149	175	165	
Best Possible Score								
47.0								
Worst Possible Score								
235								
Alterantives Ranking (1-7): Core Factors +								
Natural Factors	1	3	2	4	4	7	6	