#### LAST CHANCE GRADE



Community Open House 7/19/18



#### **Last Chance Grade Presenters and Panel Members**









State Senator Mike McGuire











### Agenda

- Presentation
  - Project Update
  - -Risk Assessment Update
- Question and Answer Period with Panel
- Open House and Additional Q&A



#### **Outline**

- Recent History
  - Process Overview
- Current Activities
  - Preliminary Geotechnical Studies
  - Expert-based Risk Assessment
- Next Steps
  - Beginning Environmental





# Two Paths to Safe, Smart, & Sustainable Solutions

# Keep Road Open & Safe

- Monitor
- Maintain
- Repair \$35M

#### **Long-Term Solution**

- \$10M Long Lead
  Project
  - -Risk Assessment
  - -Prelim Geotech
  - -Environmental



## Storm Damage Repairs

2016 and 2017 Storm Damage

\$35M approved total (\$27M in construction

costs)



#### Wilson Creek Wall





#### PM 15.0 Wall Southern Extension





#### PM 15.0 Wall Northern Extension



#### PM 15.2 Soil Nail Wall





### Monitoring and Safety Measures

- Monitoring
  - "Boots on the Ground"
  - Near Real Time Monitoring System
  - Aerial Photography
  - Ground Surveys
- Safety
  - Public Information
  - Barriers and Rail
  - Paving and Grinding



# **Project Need**

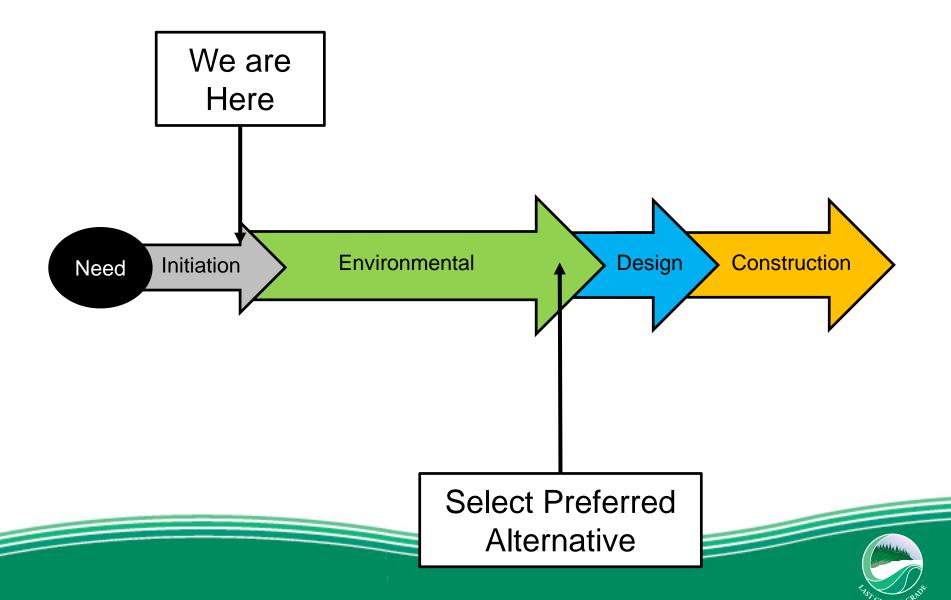
 ~\$85M in Repair Costs (Capital) since 1997

 320 mi Detour 6 hours extra

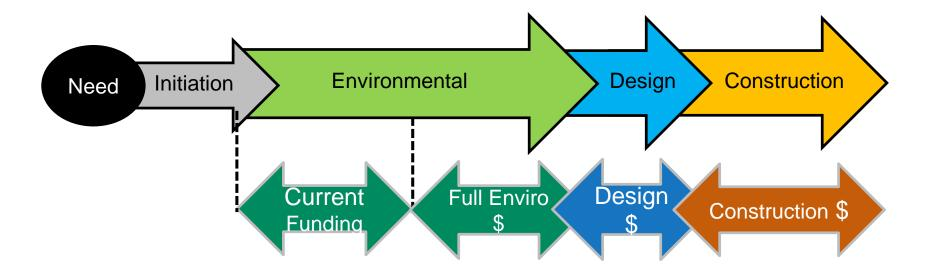
 1-Yr Closure Costs \$1.5B



## **Project Phases**



### Funding by Phase





#### Coordination and Partnerships

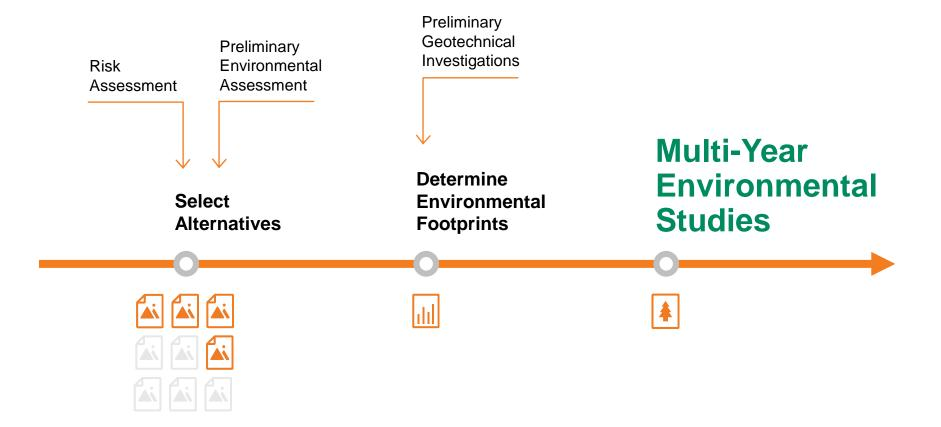
- Huffman Stakeholder Group
- LCG Partner Group
- Biological Working Group
  - 13 Resource Agencies
- Cultural Resources Working Group
- Elected Officials (Fed, State, and Local)
  - McGuire, Wood, Huffman, DeFazio, DN BOS,
    Crescent City Council, and Others



### Funding and Project Development

- 2015 Feasibility Study
- 2016 Project Study Report
  - 6 Build Alternatives
- 2017 \$5M for Preliminary Geotechnical Studies
- 2018 \$5M for Environmental Studies

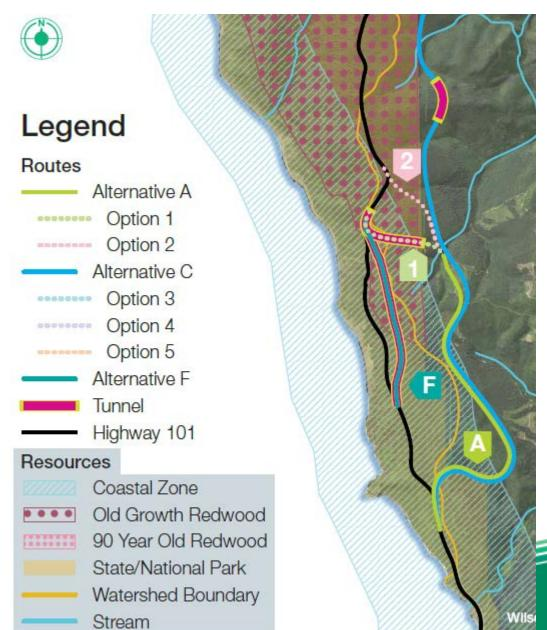




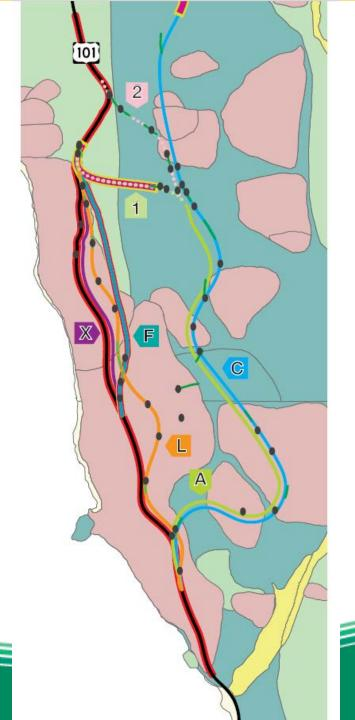




#### **ALTERNATIVE ALIGNMENTS**



# Preliminary Geotechnical Investigations



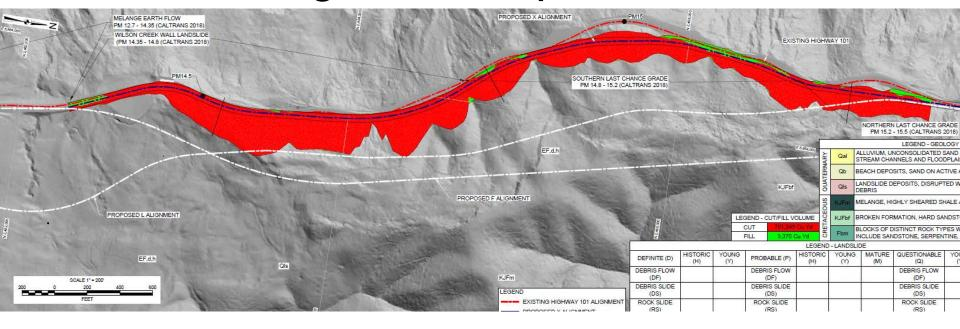


### Expert Based Risk Assessment

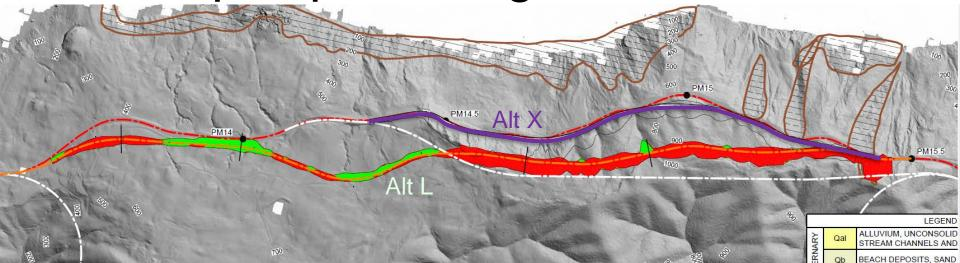
- A Tool that Helps Narrow List of Alternatives
- Independent Panel of Geotechnical Experts
- Generated Two New Alternatives
  - Alternative X
  - Alternative L



### Alt X – On Alignment Improvements



Alt L – Upslope Realignment



### Next Steps

- Summer/Fall 2018 Collaborative Scoping to Select Alternatives Using:
  - Risk Assessment
  - Preliminary Geotechnical Investigations
  - Value Analysis
- Early 2019 Initiate Multi-Year Studies
  - Smaller List of Reasonable Alternatives
- Spring 2019 Community Open House



#### FOR MORE INFORMATION

#### Website

lastchancegrade.com

#### Contact:

Jaime Matteoli, Project Manager jaime.matteoli@dot.ca.gov 707-441-2097

